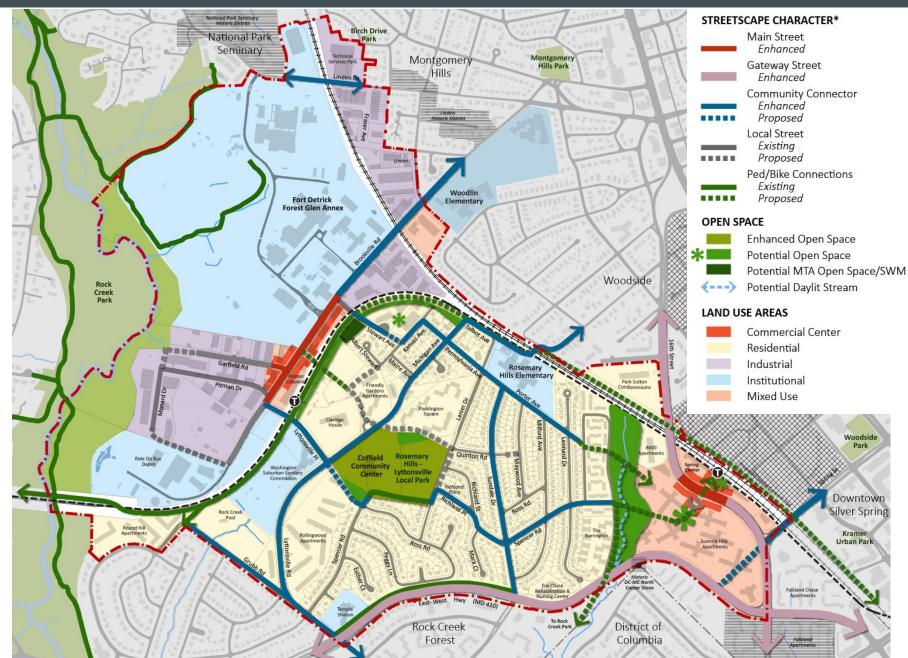


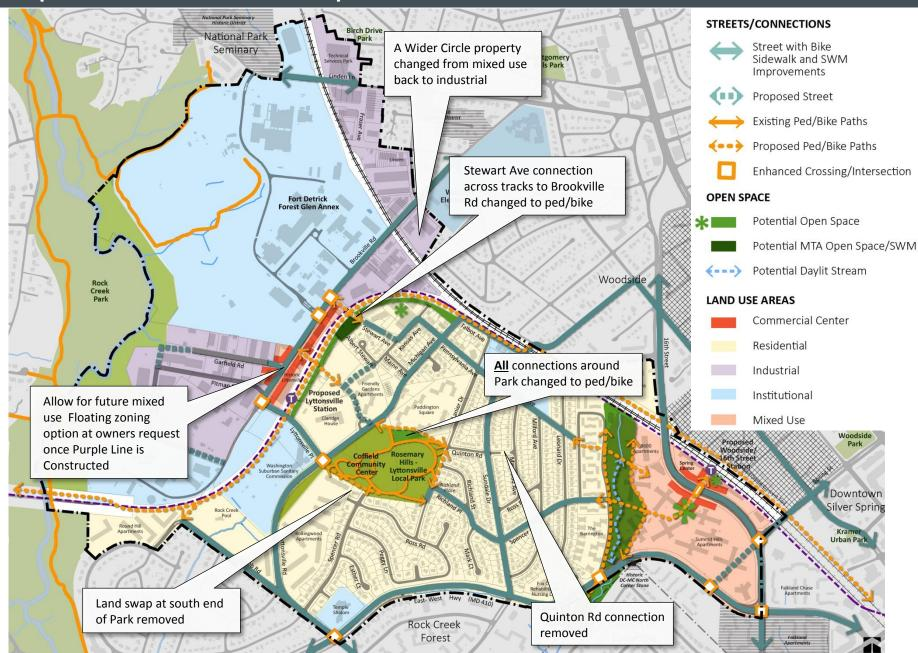
Draft Concept Framework Plan (1.21.15)





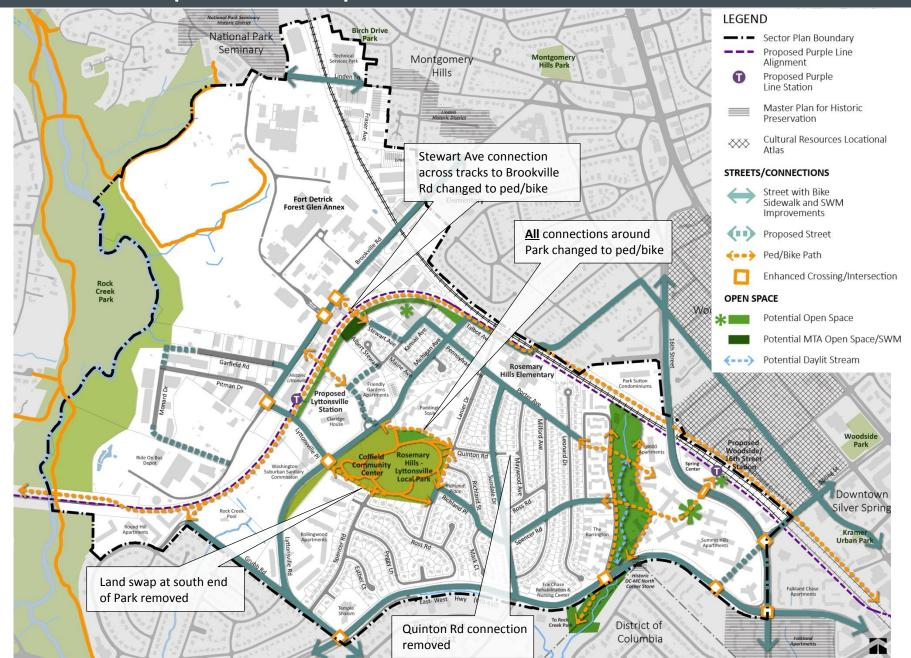
Updated Concept Framework





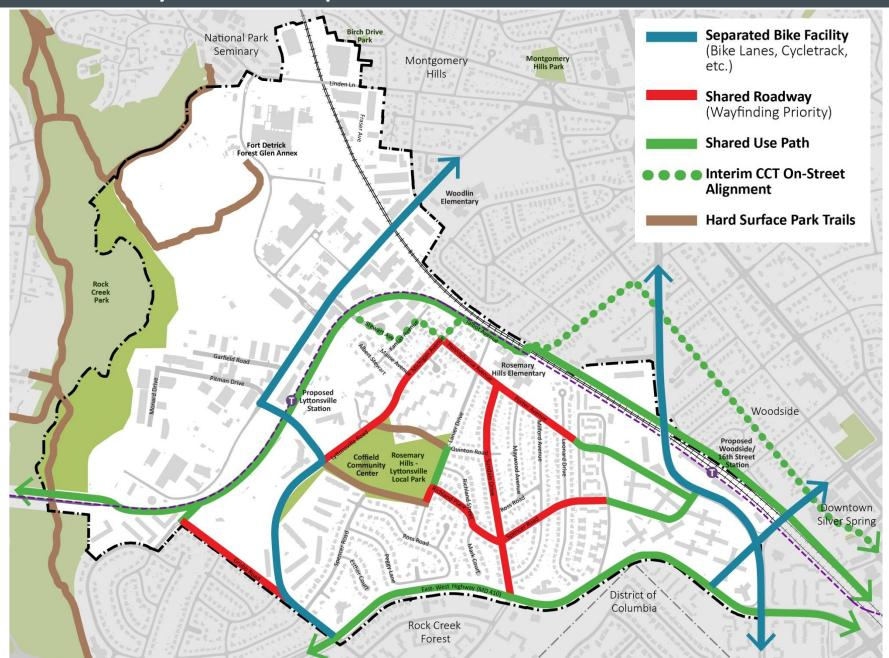
Public Space Improvements





Bikeway Concept

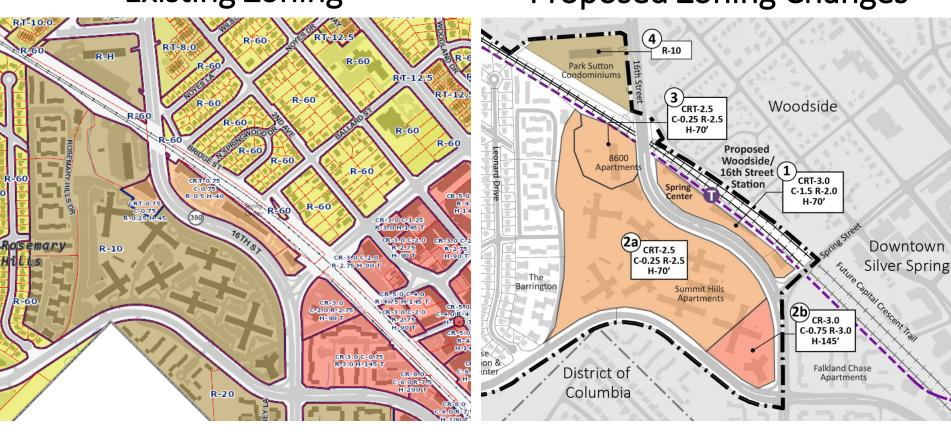




Woodside/16th Street Station Area



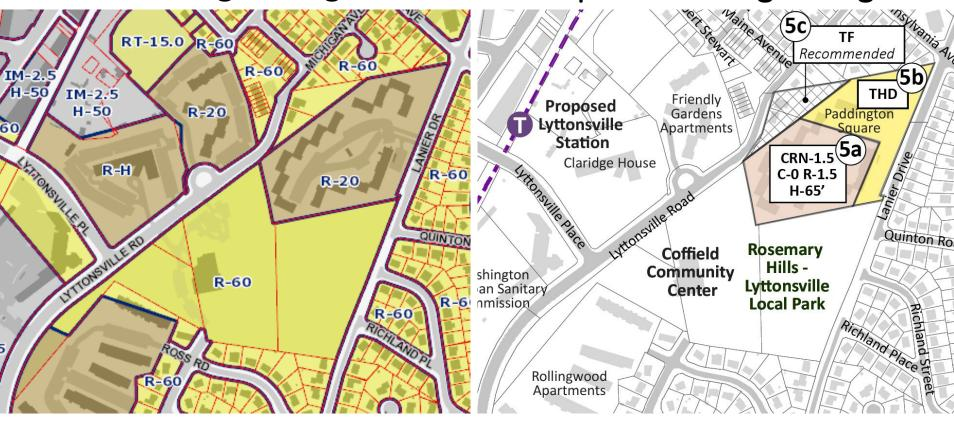
Existing Zoning



Residential Area



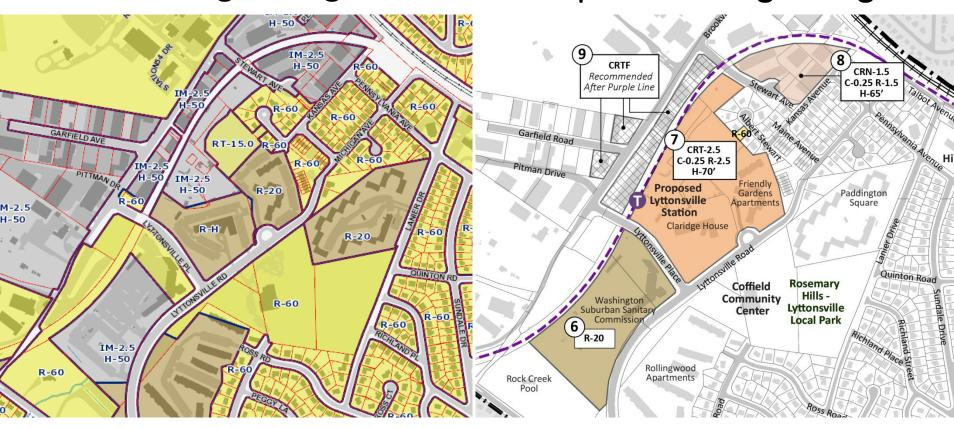
Existing Zoning



Brookville Rd/Lyttonsville Station Area



Existing Zoning



Industrial/Institutional Area



