
Corridor Cities Transitway

Analysis of Alignment Alternatives Serving Crown Farm, Life Sciences Center and Kentlands

November 5, 2009




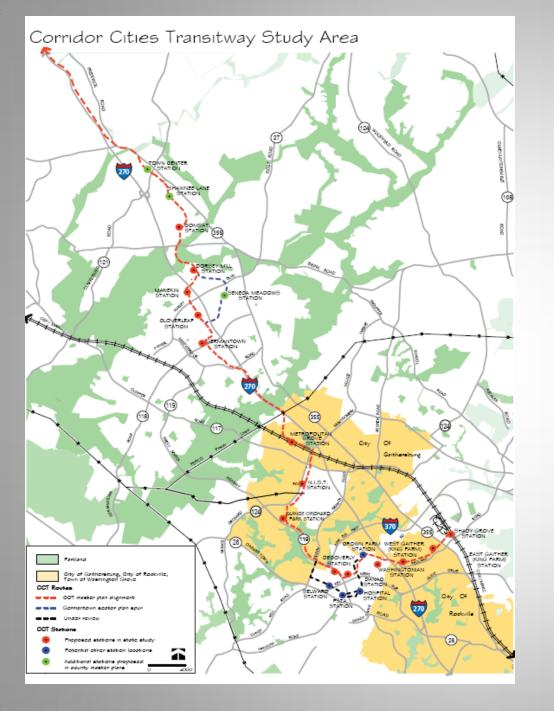
Office of Planning 6 St. Paul Street Baltimore, Maryland 21202-1614



Transitway Planning Update

Corridor Cities Transitway (CCT)Purple LineCountywide BRT Study





Corridor Cities Transitway

MDOT Studies

- I-270/US 15 Multimodal study
- Independent utility study

Northern CCT Terminus – COMSAT

MTA Alternate Alignments

Crown FarmLife Sciences CenterKentlands

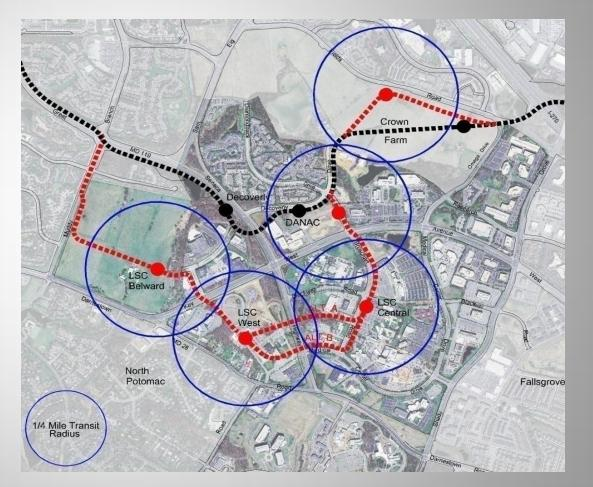


Nov 2009 – MTA Analysis of Revised Alignments

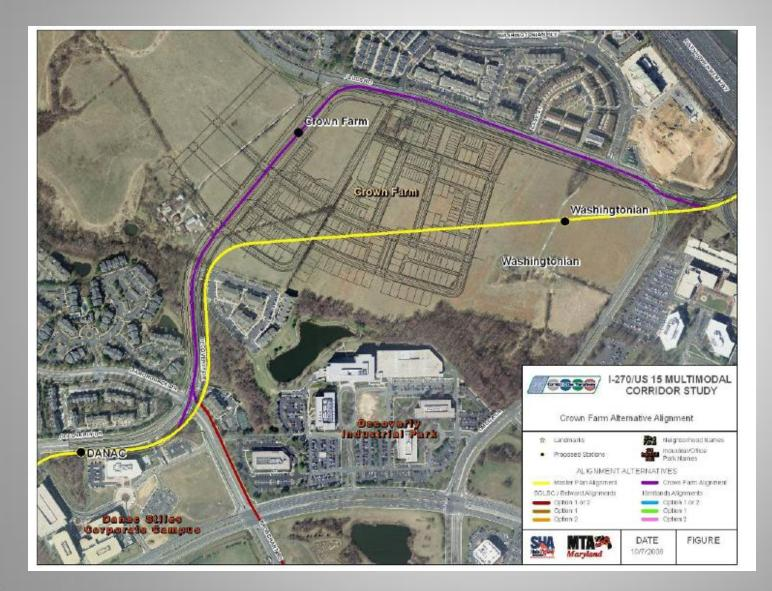


May 2010 – County Council Approves Great Seneca Science Corridor Master Plan

CCT- Previous Milestones



Crown Farm



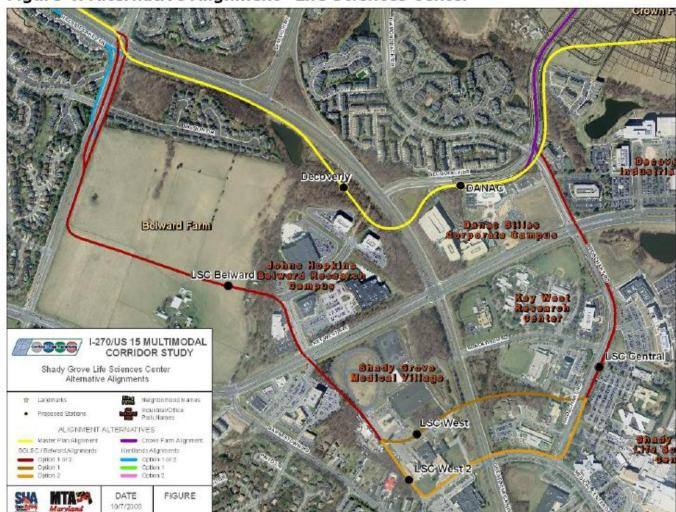
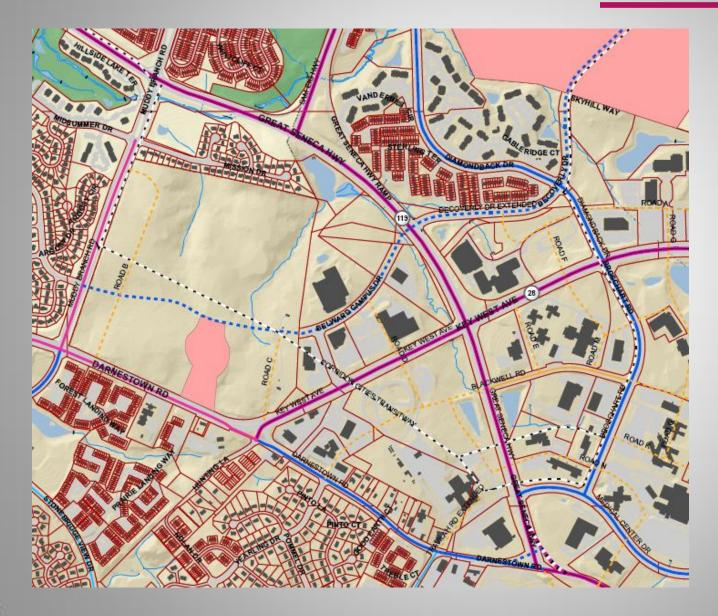


Figure 4: Alternative Alignment–Life Sciences Center

Belward Farm – Historical Setting



Kentlands



CCT – Study Milestones Leading to Selection of Locally Preferred Alternative (LPA)

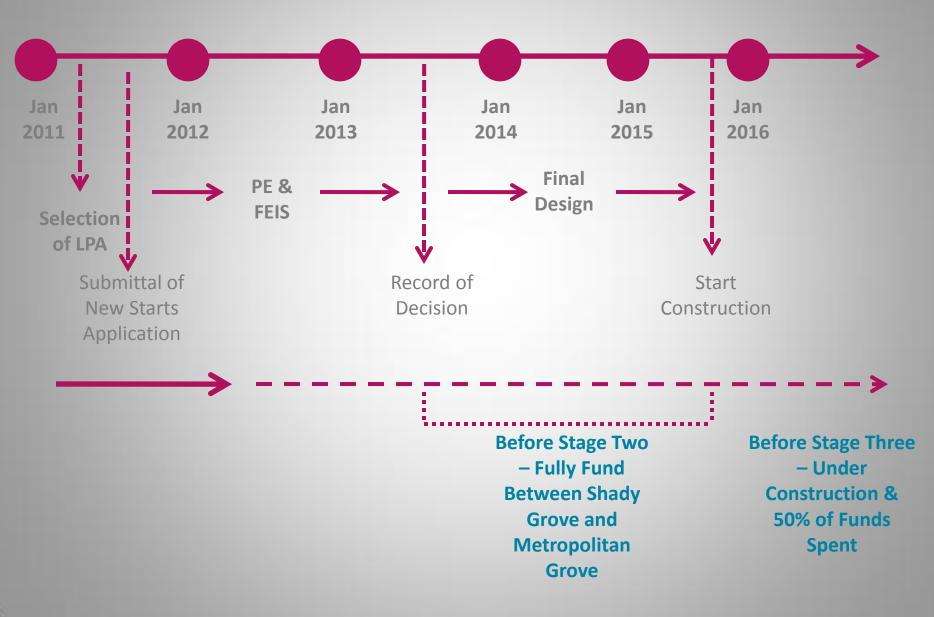
Oct/Nov – SDEIS Released

Dec – Public Hearing

Staff Will Provide Draft Testimony for Chair

Winter 2010 / 2011 – LPA Selected

GSSC Master Plan Staging

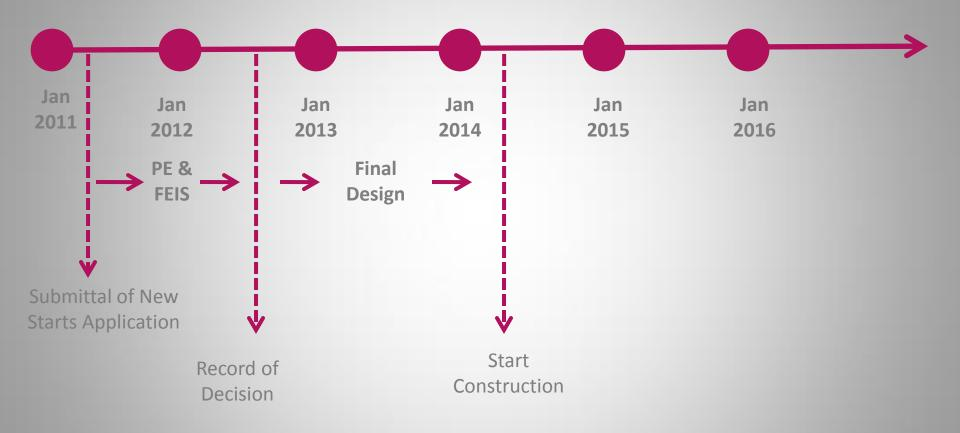


Draft Consolidated Transportation Program (\$000)


Purple Line	Current Year 2011	Budget Year 2012	2013	2014	2015	2016	Total
Planning Engineering	14,500 7,500	2,500 27,500	0 57,800	0 43,100	0 0	0 0	17,000 135,900
ROW	0	0	20,200	63,900	0	0	84,100
Construction	0	0	0	0	U	0	0
Total	22,000	30,000	78,000	107,000	0	0	237,000
ССТ	4 000	7 000	0	0	0	0	44.000
Planning	4,000 0	7,000 5,000	0	0 10,000	0 0	0 0	11,000
Engineering	0	3,000 0	10,000 0	10,000 0	0	0	25,000 0
ROW Construction	0	0	0	0	0	0	0
Total	4,000	12,000	10,000	10,000	0	0	36,000
Baltimore Red Line	2						
Planning	19,558	3,700	0	0	0	0	23,258
Engineering	6,000	30,300	48,600	50,000	0	0	134,900
ROW	0	0	10,400	32,500	0	0	42,900
Construction	0	0	0	0	0	0	0
Total	25,558	34,000	59,000	82,500	0	0	201,058

Bethesda South	Connecticut Avenue	Lyttonsville	16 th Street	Silver Spring Transit Center	Fenton Street	Potential Dale Drive	Manchester Place	Arliss Street	Gilbert Street	Takoma/Langley Park


Purple Line – New Starts Process




Bethesda South Concept



Bethesda South Concept




Station Entry Perspective



Pedestrian Bridge Underside Perspective

-



Pedestrian Bridge Deck Perspective

Retail Shop Shown



MTA Purple Line Standing Working Group

Sample Topics

Capital Crescent Trail

Green Trail

Bethesda South

Connecticut Avenue

Silver Spring Transit Center

Bonifant Street

Arliss Street

Gilbert Street

Participants

Planning Department

Department of Parks

MCDOT

SHA

Fire & Rescue

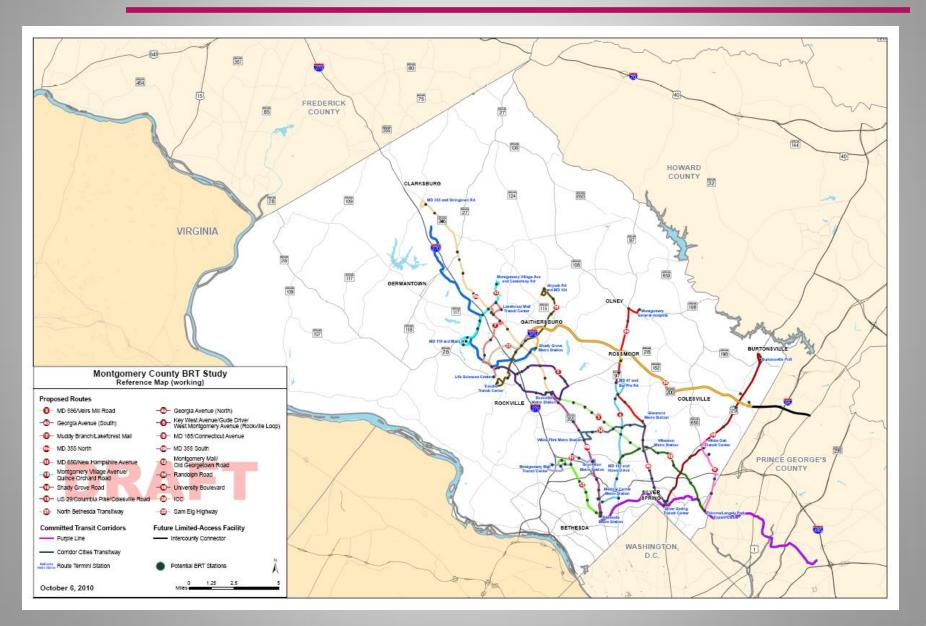
Work Program Elements

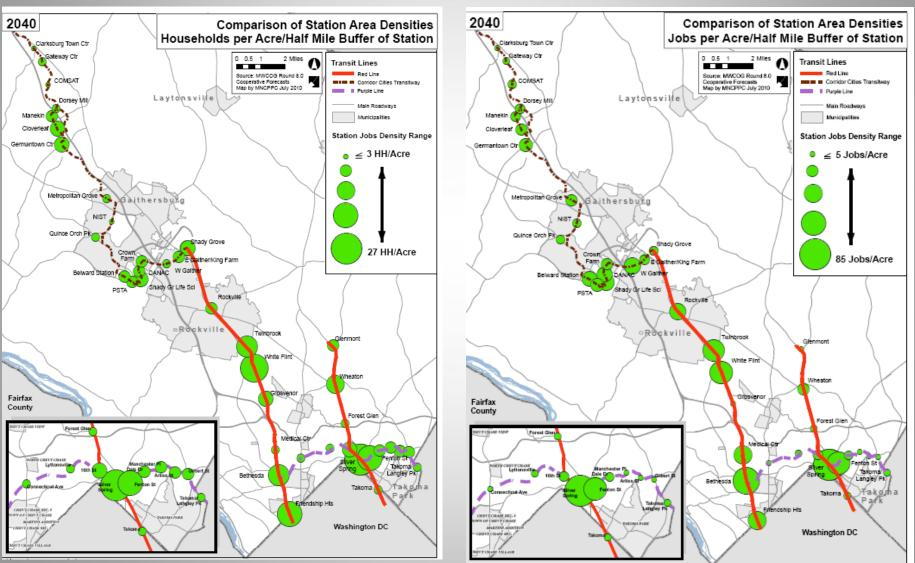
Chevy Chase Lake

Long Branch

Town of Chevy Chase Mitigation Group & Other Outreach Efforts

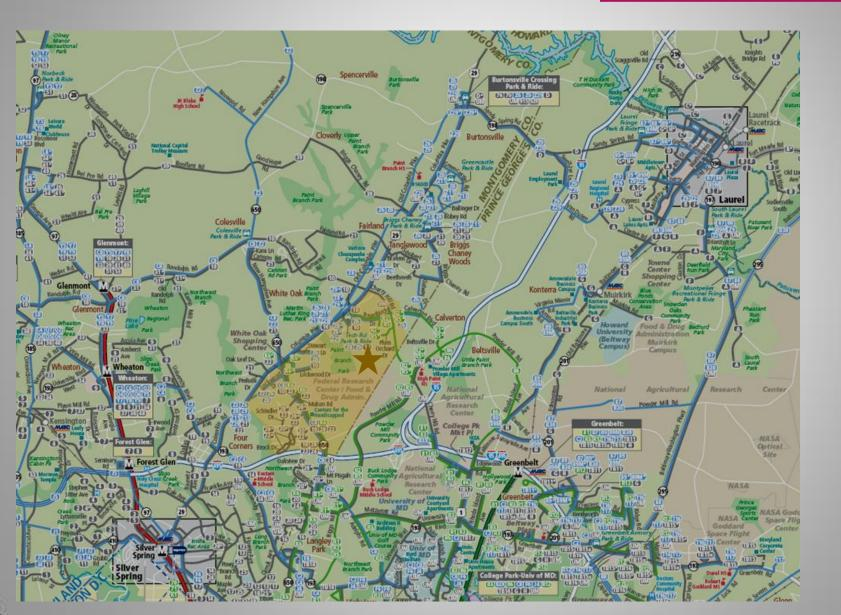
Development Review



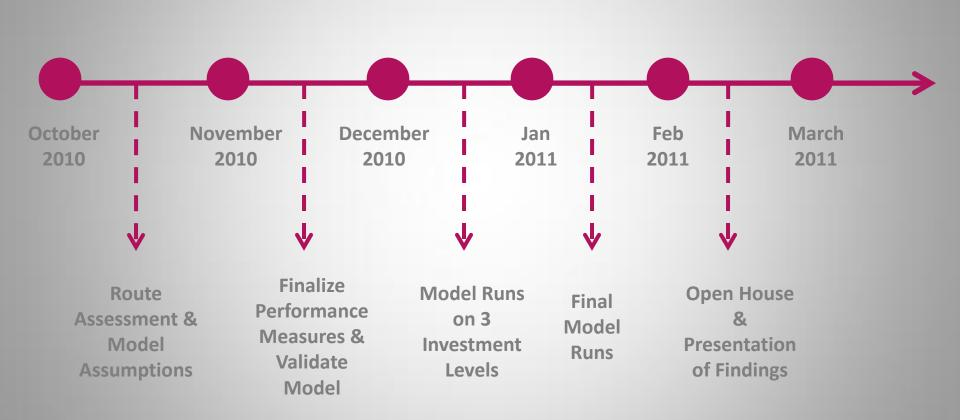


id based on man symbolog

East County Transit Service Framework



Countywide Bus Rapid Transit Study



	White Flint	Kensington	Takoma Langley	Wheaton	Long Branch	Chevy Chase Lake	East County
Rockville Pike							
Veirs Mill Road							
University Blvd.							
Connecticut Ave.							
US 29							•
New Hampshire Ave.							
Georgia Ave.							


Corridor Cities Transitway

Analysis of Alignment Alternatives Serving Crown Farm, Life Sciences Center and Kentlands

November 5, 2009



Office of Planning 6 St. Paul Street Baltimore, Maryland 21202-1614



Transitway Planning Update

Corridor Cities Transitway (CCT)Purple LineCountywide BRT Study

