AGENDA ITEM #7 June 12, 2012

Public Hearing

M E M O R A N D U M

June 8, 2012

TO:	County Council
FROM:	Jeffrey L. Zyontz, Legislative Attorney

SUBJECT: Public Hearing - Planning Board Draft Amendment to the Master Plan for Historic Preservation: Upper Patuxent Area

On February 28, 2012, the Montgomery County Planning Board transmitted to the Council the Planning Board Draft Amendment to the Master Plan for Historic Preservation: Upper Patuxent Area. The Council announced this public hearing at its meeting on May 1, 2012. The Planning, Housing, and Economic Development Committee has tentatively scheduled a worksession on this item on June 25, 2012 at 2:00 PM.

This Planning Board Draft Amendment evaluated 31 historic resources (2 districts and 29 sites) located primarily in the Upper Patuxent area. The Amendment included an area history and identifies resources for future evaluation. The Planning Board recommended 2 districts and 10 sites for inclusion in Master Plan for Historic Preservation and that 19 sites not be designated. Design guidelines are recommended, but not specified, for the Clagettsville Historic District. The Board recommended retaining Parr's Spring on the Locational Atlas, even if the Council does not designate the site.

The Planning Board updated the Locational Atlas and Index of Historic Sites in Montgomery County, Maryland by adding 3 sites recommended for designation and removing 18 of 19 sites not recommended for designation. The Luther W. Moore Farm is recommended for retention on the Locational Atlas. The site is not recommended for designation by the Planning Board but is recommended for designation by the Historic Preservation Commission. In addition, the Planning Board removed 23 parcels from the two historic districts recommended for designation.

The 137.85-acre Moles-Burdette Farm is recommended for designation. This site is subject to an agricultural easement under the Maryland Agricultural Land Preservation Foundation (MALPF) program. The Foundation suggests that prior approval from the Foundation must be sought before designation. This is an issue of State significance, as it suggests a conflict between MALPF easements and historic preservation. This issue will be discussed by the Planning, Housing, and Economic Development Committee at its June 25 worksession.

This packet contains: C	ircle page
Letter from MALPF to County Executive10Letter from Maryland Historic Trust10	$1 - 101 \\ 02 - 106 \\ 07 - 108 \\ 09 - 110 \\ 11 - 112$

F:\Zyontz\Historic Preservation\Upper Patuxent Amendment\PH Memo.doc

February 2011

planning board draft

Upper Patuxent Area Historic Resources

An Amendment to the Master Plan for Historic Preservation in Montgomery County









 \bigcirc

Montgamery County Planning Department Maryland-National Capital Park and Planning Commission

Upper Patuxent Area Historic Resources

An Amendment to the Master Plan for Historic Preservation in Montgomery County planning board draft


Abstract

This document contains the text and supporting graphics for the Planning Board's draft Upper Patuxent Area Historic Resources, An Amendment to the Master Plan for Historic Preservation in Montgomery County. It amends the Master Plan for Historic Preservation in Montgomery County, Maryland (1979), as amended; the Damascus Master Plan (2006); the General Plan (On Wedges and Corridors) for the Physical Development of the Maryland-Washington Regional District in Montgomery and Prince George's Counties (1964), as amended; and the Preservation of Agriculture and Rural Open Space Functional Master Plan (1980), as amended.

This Planning Board Draft Amendment presents the results of the Planning Board's evaluation of 31 historic resources (two districts and 29 sites) located primarily in the upper portion of Planning Area 15 (Patuxent). The Amendment also includes an area history and identifies resources for future evaluation. The Planning Board recommends that two districts and 10 sites be designated on the Master Plan for Historic Preservation, that 19 sites not be designated, and that staff and the County Council take up the issue of design guidelines for one of the districts. In the course of this evaluation, the Planning Board updated the Locational Atlas and Index of Historic Sites in Montgomery County Maryland by adding three sites recommended for designation; removing 18 of 19 sites not recommended for designation; and removing 23 parcels that the Board excluded from the two historic districts that it recommended for designation. The Board asks for the County Council's recommended for designated and notes that the Atlas will be updated as necessary following the County Council's evaluation of the resources.

source of capies The Maryland-National Capital Park and Planning Commission 8787 Georgia Avenue Silver Spring, Maryland 20910

Online at www.MontgomeryPlanning.org/historic/upperpatuxent



Prepared by Montgomery County Planning Department February 2011

The Master Plan for Historic Preservation

The Master Plan for Historic Preservation is a functional master plan with countywide application. The plan and the Historic Preservation Ordinance, Chapter 24A of the Montgomery County Code, are designed to protect and preserve Montgomery County's historic and architectural heritage. When a historic resource is placed on the Master Plan for Historic Preservation, the adoption action officially designates the property as an historic site or historic district, and subjects it to the further procedural requirements of the Historic Preservation Ordinance.

Designation of historic sites and districts serves to highlight the values that are important in maintaining the individual character of the County and its communities. It is the intent of the County's preservation program to provide a rational system for evaluating, protecting and enhancing the County's historic and architectural heritage for the benefit of present and future generations of Montgomery County residents. The accompanying challenge is to weave protection of this heritage into the County's planning program so as to maximize community support for preservation and minimize infringement on private property rights.

The following criteria apply, as stated in Section 24A-3 of the Historic Preservation Ordinance, when historic resources are evaluated for designation in the Master Plan for Historic Preservation:

1. Historical and cultural significance

The historic resource:

- a. has character, interest, or value as part of the development, heritage or cultural characteristics of the County, State, or Nation;
- b. is the site of a significant historic event;
- c. is identified with a person or a group of persons who influenced society; or
- d. exemplifies the cultural, economic, social, political or historic heritage of the County and its communities; or
- 2. Architectural and design significance

The historic resource:

- a. embodies the distinctive characteristics of a type, period or method of construction;
- b. represents the work of a master;
- c. possesses high artistic values;
- d. represents a significant and distinguishable entity whose components may lack individual distinction; or
- e. represents an established and familiar visual feature of the neighborhood, community, or County due to its singular physical characteristic or landscape.



Implementing the Master Plan for Historic Preservation

Once designated on the Master Plan for Historic Preservation, historic resources are subject to the protection of the Montgomery County Preservation Ordinance, Chapter 24A of the County Code. Any substantial changes to the exterior of a resource or its environmental setting must be reviewed by the Historic Preservation Commission and a Historic Area Work Permit issued under the provisions of the County's Preservation Ordinance, Section 24A-6, before the work may proceed. In accordance with the Master Plan for Historic Preservation and unless otherwise specified in a master plan amendment, the environmental setting for each site, as defined in Section 24A-2 of the Ordinance, is the entire parcel on which the resource is located as of the date it is designated on the Master Plan.

Designation of the entire parcel provides the County adequate review authority to preserve historic sites in the event of development. It also ensures that, from the beginning of the development process, important features of these sites are recognized and incorporated in the future development of designated properties. In the case of large acreage parcels, the amendment may provide general guidance for the refinement of the setting by indicating when the setting is subject to reduction in the event of development; by describing an appropriate area to preserve the integrity of the resource; and by identifying buildings and features associated with the site which should be protected as part of the setting. For a majority of the sites designated, the appropriate point at which to refine the environmental setting will be when the property is subdivided.

Public improvements can profoundly affect the integrity of an historic area. Section 24A-6 of the Ordinance states that a Historic Area Work Permit for work on public or private property must be issued prior to altering an historic resource or its environmental setting. The design of public facilities in the vicinity of historic resources should be sensitive to and maintain the character of the area. Specific design considerations should be reflected as part of the Mandatory Referral review processes.

In many cases, the parcels of land on which historic resources sit are also affected by other planned facilities in a master plan; this is particularly true with respect to transportation right-of-way. In general, when establishing an environmental setting boundary for a historic resource, the need for the ultimate transportation facility is also acknowledged, and the environmental setting includes the entire parcel minus the approved and adopted master planned right-of-way. In certain specific cases, however, the master planned right-of-way directly affects an important contributing element to the historic resource. In such cases, the amendment addresses the specific conflicts existing at the site, and suggests alternatives and recommendations to assist in balancing preservation with the implementation of other equally important community needs.

In addition to protecting designated resources from unsympathetic alteration and insensitive redevelopment, the County's Preservation Ordinance also empowers the County's Department of Permitting Services and the Historic Preservation Commission to prevent the demolition of historic buildings through neglect.

The Montgomery County Council passed legislation in September 1984 to provide for a tax credit against County real property taxes to encourage the restoration and preservation of privately owned structures located in the County. The credit applies to all properties designated on the Master Plan for Historic Preservation (Chapter 52, Art. VI). Furthermore, the Historic Preservation Commission maintains current information on the status of preservation incentives including tax credits, tax benefits possible through the granting of easements on historic properties, outright grants, and a low interest loan program.

Context	7
History Geography Land Surveys and Patents Farming Practices Settlement Patterns Industry Communities Transportation Methodism Architecture	11 11 12 14 17 18 23 28 29
The Amendment	37
Historic Resources Sites and Districts Recommended for Designation on the Master Plan Sites Not Recommended for Designation on the Master Plan	41 41 83
mapsMap 1 Resource LocationsMap 2 Upper Patuxent Area Historic ResourcesMap 3 Friendship (10/1)Map 4 Parr's Spring (15/1)Map 5 Molesworth-Burdette Farm (15/5)Map 6 Clagettsville Historic District (15/8)Map 7 Shipley-Mullinix Farm (15/13)Map 8 Clagett-Brandenburg Farm and Tobacco House (15/16)Map 9 Sarah Brandenburg Farm (15/17)Map 10 Mt. Lebanon Methodist Protestant Church and Cemetery (15/20)Map 11 Etchison Historic District (15/29)Map 12 Chrobot House (15/71)Map 13 Basil Warfield Farm (15/73)Map 14 Mt. Lebanon School/Site of Mt. Lebanon Methodist Episcopal Church (15/117)table 1 Sites and Districts Evaluated by the Planning BoardTable 2 Sites and Districts Recommended for Designation on the Master PlanTable 2 Sites and Districts Recommended for Designation on the Master Plan	8 38 44 46 48 50 64 66 68 70 72 76 78 80 39 43
Table 3 Clagettsville Historic District Table 4 Etchison Historic District Table 5 Sites Not Recommended for Designation on the Master Plan Table 6 Summary of Resources, Tax Identification Numbers, and Planning Board Actions	60 74 85 87
figures Figure 1 Detail, 1861 Charles Heyne Map of Virginia, Maryland, and Delaware Figure 2 Plat Map of Mullinix Mill Road and Damascus Road Figure 3 Detail, 1862 Simon J. Martenet Map of Carroll County Figure 4 Detail, 1865 Martenet and Bond Map, Montgomery County, District 2: Clarksburg Figure 5 Detail, 1865 Martenet and Bond Map, Montgomery County, District 1: Cracklin Figure 6 Detail, 1879 G.M. Hopkins Atlas of Montgomery County, District 2: Clarksburg Figure 7 Detail, 1879 G.M. Hopkins Atlas of Montgomery County, District 1: Cracklin Figure 8 Detail, 1879 G.M. Hopkins Atlas of Montgomery County, District 1: Cracklin Figure 8 Detail, 1909 USGS Map, Damascus Quadrant Figure 9 Descendants of Nehemiah Moxley Residing In or Near Clagettsville Figure 10 Plan of Chrobot House	11 25 26 32 33 34 35 53 77

6



Context

Purpose and Scope

This amendment presents the results of the Planning Board's evaluation of 31 up-County resources comprising 95 tax parcels. The Board considered the resources to determine whether they should be added to, retained on, or removed from the Locational Atlas and Index of Historic Sites in Montgomery County, Marylond and recommended for designation on the Master Plan for Historic Preservation. Resources are designated when the County Council approves the amendment and the Maryland-National Capital Park and Planning Commission adopts it. Resources are added to and removed from the Locational Atlas by action of the Planning Board, which has jurisdiction over Atlas updates.

The Planning Board evaluated two districts and 29 individual sites." The Planning Board recommends that two historic districts and ten sites be added to the Master Plan. For each of these resources, the Planning Board recommendation includes, as appropriate:

- a summary of historical and architectural significance, a finding on the designation criteria met, and any
 determinations on public interest factors that were applied²
- a recommended environmental setting (for individual sites), with guidance for review in the case of subdivision or development, or historic district boundaries (for historic districts)
- a categorization of parcels, buildings, structures, or features as contributing or noncontributing to the significance of the resource.

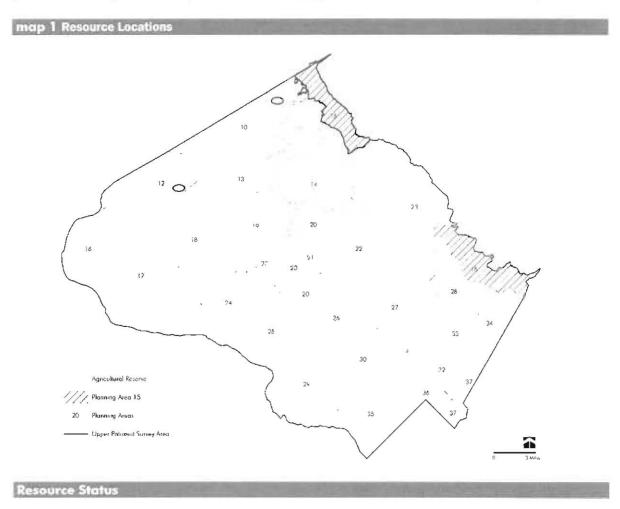
This Amendment also includes a history of the Upper Patuxent area, where most of the resources are located, and identifies additional resources for future evaluation.

¹ The Historic Preservation Commission evaluated two districts and 36 siles, seven more than the Planning Board because the Board chose to evaluate those seven porcels as parts of districts rather than as individual sites.

² The Public Hearing Draft, which presents the Historic Preservation Commission's recommendations, evaluates resources based on the historical and architectural significance criteria specified in Section 24A-3(b) of the Historic Preservation Ordinance (Montgomery County Code, Section 24A. Historic Resources Preservation). The Planning Board Draft considers historical and architectural significance, as well as public interest factors. Page 22 of the Master Plan for Historic Preservation states that "after receiving the recommendation of the [Historic Preservation] Commission, the Montgomery County Planning Board ...hold[s] a Public Hearing to make its determination, using the same criteria, considering the purposes of the ordinance, and balancing the importance of the historic property with other public interests."

Resource Locations

The resources in this omendment are located mainly in the northeastern region of the County (see Map 1) in Planning Area 15 (Patuxent). Some resources are located in Planning Areas 10, 12, and 14. The Upper Potuxent area stretches from Porr's Spring and the Frederick/Montgomery County boundary on the north to the village of Etchison and Hiplsley Mill Road on the south. The Patuxent River forms most of its eastern boundary, while Kemptown, Ridge, Domascus, and Laytonsville Roads form part of its western boundary. Two resources (10/18 and 12/10) that don't adjoin the Potuxent Planning Area were included at their owners' requests.



Most resources evaluated in this Amendment were listed on the original 1976 Locational Atlas. During worksessions, the Planning Board updated the Atlas by adding and removing resources. The Planning Board added to the Atlas three previously unidentified sites (15/71, 15/73, 15/117) that it recommended for designation in the Master Plan. It also removed from the Atlas 18 sites not recommended for designation, as well as 23 parcels autside the recommended boundaries of the two historic districts recommended for designation.

The original 1976 Locational Atlas included one resource within the Upper Patuxent area (the Perry Etchison House, 15/23) that the Council previously added to the Master Plan as well as several resources that the Board removed from the Atlas in prior amendments to the Master Plan for Historic Preservation.



Agrarian Character and Zoning

The resources in this amendment are within or near the County's 106,000-acre Agricultural Reserve. Zoning in the Reserve helps preserve the area's agricultural and rural character and the limited commercial nature of its small crossroad communities.

Several of the resources are located on Rustic Roads and Exceptional Rustic Roads, designations that recognize and seek to preserve the roads' rural and historic character.³ The resources considered in this amendment farms, farmsteads, outbuildings, villages, churches, as well as former schools, crossroads gas stations, stores, and blacksmith shops—contribute significantly to the area's agricultural and rural character. They reinforce the purposes of the zoning and rustic road designations and the intents of the master plans that proposed them.

The Preservation of Agriculture and Rural Open Space Functional Master Plan (1980) first proposed the Agricultural Reserve and Rural Cluster zones to help preserve formland, rural open space, farming, and ancillary land uses that support farming. The Plan notes that one of the public purposes served by preserving formland is the preservation of rural lifestyles:

"The Caunty has a rich agricultural heritage, a blend of two cultural traditions, one stemming from English planters who arrived in the 18th century, the other from Pennsylvania German and Quaker farmers of the 19th century. These two farming and cultural traditions are reflected in the blend of building materials and types evident in the County. The entire agricultural scene describes a culture and is ... instructive. [Farmland] preservation encourages and fosters a rural lifestyle important to Montgomery County. It is still possible today to see vestiges of Montgomery County's agrarian heritage in the rural villages as well as in parts of the Study Area. It is a viable land use alternative for those who desire such a life style." (page 30)

Rural lifestyles are supported and instructed by a physical environment that preserves elements of Montgomery County's agricultural heritage – its landscopes, buildings, structures, villages, and local landmarks. Farmland preservation alone is insufficient to preserve these cultural resources: since the Locational Atlas was first published in 1976, many resources have been removed due to demolition, decay, and fire. This Amendment, the first for the planning areas predominantly within the Agricultural Reserve, helps ensure the continuity and viability of Montgomery County's rural lifestyles. Because designation on the Moster Plan for Historic Preservation does not limit the uses to which buildings and structures may be put but only regulates exterior additions and alterations, they may be put to new and innovative uses that sustain and invigorate Montgomery County's agricultural lifestyles and economy. The key elements that preserve agricultural land and historic resources were created at least thirty years ago----and designating the recommended resources will help fulfill Montgomery County's vision for preserving its rural heritage and forming lifestyles.

Resources for Future Evaluation

The following resources are not on the Locational Atlas and were not evaluated as part of this omendment, but have potential significance and should be evaluated for designation in the future:

- Day Farm, 13819 Penn Shop Road, location of the headwaters of the Patuxent River and two boundary markers—the Frederick County/Montgomery County and Montgomery County/Howard County boundary markers
- East side of Ridge Road, near its junction with Penn Shop Road, location of the Montgomery County/Frederick County boundary stone
- All other baundary markers and marker sites discussed in the 1980 Frederick-Montgomery-Howard County Resurvey conducted by the Maryland Geological Survey at the request of the Maryland Assembly, including those outside of the Upper Potuxent Area
- 26500 Mullinix Mill Rood
- 26627 Mullinix Mill Rood
- 8481 Gue Road

³ Resources on Rustic or Exceptional Rustic Roads include: 10/18 Burdlette-Riddle Farm on Purdum Road, an Exceptional Rustic Road, 15/71 Chrobat House on Hipsley Mill Road, a Rustic Road, and 12/10 Jomes Lauman on a property bounded by Peach Tree Road and Barnesville Roads, both Rustic Roads, and West Old Baltimore Road, an Exceptional Rustic Road

- Holsey Road/Friendship Area, including but not limited to 27509 Ridge Road, 27700 Ridge Road, and 9020 and 9032 Holsey Road, a historically block community
- Chrome Mines of Montgomery County, including those in Etchison •

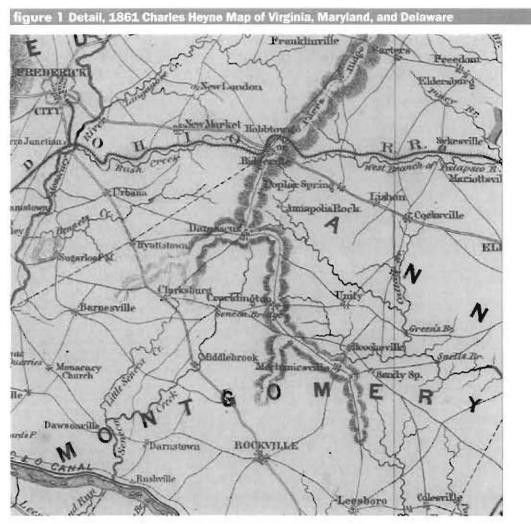


History (In this section, resources in **bold** are evaluated in this omendment) Geography

Located within the Piedmont Plain, the Upper Potuxent area is choracterized by steep ridges, rolling hills, fertile volleys, and a network of rivers and streams.

Ridges

Parr's Ridge is part of a series of ridges that run southwest through the northern portions of Moryland. Parr's Ridge enters the Upper Patuxent at its northeastern tip and runs through Damascus to Route 355 and the Potomac River. Joining Parr's Ridge in Damoscus is the Southeast Ridge, which runs south to Laytonsville through part of the Upper Patuxent. Parr's Ridge contains the County's highest elevation, 880 feet, on a property within the Upper Patuxent's northeastern tip.⁴ Parr's Ridge was named after John Parr, an 18th century settler who owned land near the present-day junction of Montgomery, Frederick, Howard, and Carroll Counties. Parr also lent his name to Parrsville near Mt. Airy in Corroll County and Parr's Spring (15/1), which marks the junction of the four counties.



Parr's Ridge, running through Frederick, Carroll, Anne Arundel (now Howard), and Montgomery Counties (Library of Congress)

⁴ The property containing the highest elevation in Montgomery County is 13949 Penn Shop Road, tax parcel 12-60781, now occupied by the Mt. Airy Full Gospel Church.

Rivers

Land east of Parr's Ridge is within the Patuxent River watershed. The Patuxent River forms the boundary between Montgomery and Howard counties. Through the 18th and early 19th centuries, the upper Patuxent River was known as Snowden's River, after Richard Snowden, a 17th century emigrant to Maryland. The Patuxent River's headwaters originate in Montgomery County on a property containing boundary stones that mark boundaries with Frederick and Howard counties. In 1985, the Maryland Geological Survey designated the Montgomery-Howard boundary marker as the headwaters of the Patuxent, dispelling the frequent misconception that Parr's Spring to the northeast formed the Patuxent's headwaters.⁵ Parr's Spring is the headwaters of the Patapsco River, which forms the boundary between Howard and Carroll Counties.

The land west of Parr's Ridge drains to the Monocacy and Potomac Rivers, via Bennett Creek and the Fahrney Branch, through Frederick. The springhouse on Friendship (10/1) in Clagettsville marks the headwaters for Bennett Creek. The Fahrney Branch is likely the "northwestern branch of Bennetts Creek" referred to in an early land patent for land above present-day Clagettsville.⁶

Land Surveys and Patents

Montgomeny County

The earliest land grants (patents) in what eventually became Montgomery County date from the 1680s, when Montgomery County was still part of Charles County. Speculators, both from England and the more settled areas in southern Maryland, started surveying the land and taking out land patents in what became present day Washington D.C. and Montgomery County, first on the lower reaches of Rock Creek and then along the lower reaches of the Potomac and Patuxent Rivers. Wealthier speculators typically did not inhabit or settle the land themselves, but instead leased the land to tenant farmers. Eventually, the speculators sold off small tracts, often to settlers who had come to Maryland as indentured servants and gained their freedom.

Uppe Rubsen:

The earliest land grants in the Upper Patuxent date to the 1740s. The steep terrain, distance from established settlements, and lack of navigable rivers may have prevented earlier exploration. The patents in the Upper Patuxent usually started out as small tracts and often were resurveyed and re-patented over time to include more area.

The Prince George's Era

Four known patents date from the period when the Upper Patuxent was still within Prince George's County, divided from Charles County in 1696.

The first was granted in 1741 to James Brooke (1705-1784). Known as Brooke's Chance,⁷ the 20-acre tract was located in the southern portion of the Upper Patuxent along the Patuxent River, between Annapolis Rock Road and Etchison, to the east of Route 108 (Damascus Road), near the **Colonel Lyde Griffith/Merhle** Warfield Farm (15/27). Brooke later enlarged the tract.⁸ In 1764, James Brooke increased his holdings in the same vicinity of Brooke's Chance, by patenting Brooke Fields,⁹ a tract of 1,663 acres that was a resurvey of Silence, a Resurvey.¹⁰

⁵ Kenneth A. Schwarz, Department of Natural Resources, Maryland Geological Survey Special Publication No. 1, Frederick-Montgomery-Howard County Boundary Line Resurvey of 1980, prepared in cooperation with Representatives of Frederick County, Montgomery County and Howord County, 1985, page 1, The property containing the Montgomery-Howard County marker is 13819 Penn Shop Road.

⁶ Black WalnutPlains, 100 acres to Edward Busey, Patented Certificate 350, patented October 27, 1748, MSAS 1203-415, at www.plats.net, in Prince George's County Circuit Court Land Survey, Subdivision, and Condominium Plats.

⁷ Brookes Chance, 20 Acres, to James Brooke, Patented Certificate 392, patented August 5, 1741, MSA S 1203-457, at www.plats.net in Prince George's County Circuit Court Lond Survey, Subdivision, and Condominium Plats.

⁸ Addition to Brooke Grove, Brooke Chance, and Brooke Black Meadow, 8430 Acres, to James Brooke, Certificate, dated 1762, Patent Record BC and GS 14, page 569, MSA S 1595-54; Patent, dated 1762, Patent Record BC and GS 15, page 348, MSA S 1595-55; at www.plats.net in Montgomery County Circuit Court Land Surveys and Condominium Plats, Montgomery County Circuit Court Land Surveys and Condominium Plats.

⁹ Braoke Fields, 1663 Acres, to James Brooke, Patented Čertificate 641, patented January 1, 1765, MSAS 1197-705, at www.plats.net in Frederick County Circuit Court Land Surveys and Condominium Plats.

¹⁰ Silence (a resurvey), 726 acres, to Philemon Dorsey and Elizabeth Ridgely, Patented Certificate 1420, patented August 10, 1753, MSA S 1189-1491, at www.plats.net in Anne Arundel County Circuit Court Land Surveys ond Condominium Plats.

James Brooke, a Quaker convert, played a prominent role in Montgomery County's history. In the 1720s, he became Sandy Spring's first settler, and he helped establish Sandy Spring as a Quaker community by providing the land for the Sandy Spring Meeting House. He eventually became one of the County's largest landowners. James Brooke followed in the family tradition: his Brooke ancestors had amassed substantial land holdings along the Patuxent River in southern Maryland.¹¹ He married into the Snowden family, whose members were amassing substantial land holdings on the Patuxent River in central Maryland in parts of what are now Anne Arundel, Prince George's, and lower Montgomery Counties.

The second known patent in the Upper Patuxent dating from its Prince George's era was Bush Creek Hill,¹² a 100-acre tract granted in 1744 to John Parr (died between 1746-1748). Parr patented several tracts in the area that eventually became the junction of four counties and was the namesake for Parr's Spring (15/1), Parr's Ridge, Parrsville, and Parr's Plane. He took up residence in the area. Bush Creek Hill was a long narrow patent that started along the ridge near the headwaters spring of the Patuxent River (on the Quentin Day Farm at 13819 Penn Shop Road in Montgomery County). It probably passed through Parr's Spring, the headwaters of the Patapsco River, to reach to Parrsville, now part of Mt. Airy in Carroll County. Bush Creek is a branch of the Monocacy and starts on the hill that falls to the northwest into present day Frederick. That Parr named his patent after Bush Creek shows that his orientation was toward the northwest and settlements around the town that became Frederick rather than the older settlements to the south and east in Maryland (see Figure 3).

The third known patent from this era was Hartlys Lott,¹³ a ten-acre tract granted to Francis Hartly in 1748 and later enlarged. Hartlys Lott was located near the intersection of Hipsley Mill Road and Halterman Road.

The last patent dating from the Prince George's period was Black Walnut Plains,¹⁴ a 100-acre tract granted in 1748 to Edward Busey (c 1709-1778). This patent was located in the northern portion of the Upper Patuxent on the east side of Kemptown Road between its junction with Ridge Road to the southeast (present-day Clagettsville) and the Frederick-Montgomery County boundary to the northwest.¹⁵ Edward Busey resurveyed the land around Black Walnut Plains in 1757 but never patented the enlarged tract (1,420 acres). Busey was a carpenter and one-time tenant on land along Rock Creek.¹⁶ Eventually, Black Walnut Plains was incorporated into the land patent Warfield and Snowden, granted to Charles Alexander Warfield and Ann Snowden in 1812 (2,084 acres), two members of Maryland's wealthy and prominent landholding families.¹⁷

Later Patents

In 1748, Frederick County was established from the upper portions of Prince George's County. At the same time, Frederick Town, which was platted in 1745 and is now known as the City of Frederick, became the new county seat. The lower reaches of the new county included land that in 1776 became Montgomery County.¹⁸ (Portions of Montgomery County, including Georgetown, were ceded in 1791 to the federal government for the creation of the District of Columbia.)

¹⁷ Warfield and Snowden, 2084 Acres, to Chorles A. Worfield and Ann Snowden, Patented Certificate 520, patented May 21, 1812, MSA S 1202-643, at www.plats.net in Montgomery County Circuit Court Land Surveys and Condominium Plats. Worfield and Snowden was itself a resurvey of Prospect Hills, o 3008-acre tract granted in 1796 to Major Thomas Snowden and Dr. Charles Alexander Warfield. Prospect Hills was a resurvey of Friendship Enlarged, a 1915-acre tract surveyed in 1770 and patented in 1796 to the same Thomas Snowden and Charles Alexander Worfield. Friendship Enlarged was a resurvey of Friendship, a 1575-acre tract granted to Colonel Henry Ridgely (1728-1791) in 1760. (Friendship, Patented Certificate 1510, patented April 25, 1760, MSA S 1197-1575, at www.plats.net in Frederick County Circuit Court Land Surveys and Condominium Plats). Friendship included land that Edward Busey surveyed in 1757 to expand his patent, Black Walnut Plains, but did not include the original Black Walnut Plains. Snowden and Warfield were married to Ridgely's doughters, Ann and Elizobeth, respectively. The farm known as Friendship (10/1) in Clagettsville was part of the land patented as Friendship.



¹¹ See John Thomas Scharf, History of Western Maryland (Baltimore: Regional Publishing Company, 1968, originally printed in 1882), page 774.
¹² Bush Creek Hill, 100 acres, to John Parr, Patented Certificate 433, patented February 7, 1744, MSA S 1203-500, at www.plats.net in Prince George's

County Circuit Court Land Surveys and Condominium Plats; Parr's Range, Patented Certificate 1608, SA 5 1203-1698 at www.plats.net in Prince George's Circuit Court Land Surveys and Condominium plats.

¹³ Hartlys Latt, 10 Acres, to Francis Hartly, Patented Certificate 1041, patented May 16, 1748, MSA S 1203-1112, at www.plats.net in Prince George's County Circuit Court Land Surveys and Condominium Plots.

¹⁴ Black Walnut Plains, op. cit.

¹⁵ Block Wolnut Plains was located close to Kemptown Road on or near properties with the addresses 28625, 28501, and 28515 Kemptown Road. (The latter is the Ollie and Lelia Moxiey House (15/8-6).) These properties are to the southeast of the Alfred Baker House (15/4) at 28901 Kemptown Road and formed part of the formiand awned by Alfred Baker at the time of his death. The location of Black Walnut Plains may be established by comparing the two survey plats found in Equity Coses 618 and 622 (Montgamery County Circuit Court, T #415, MSA Bax Na. 48, Loc. No. 3-55-9-48, Type of Case – Equity Years 1885-1891, No. 1) to current tox parcel maps, GIS maps produced by the Montgamery County Planning Department, and the certificates of survey for the land potents Warfield and Snowden and Prospect Hills.

¹⁶ See Lease, Y/2-3, Prince George's County Land Records, recarded March 26, 1739.

¹⁸ Edward B. Mathews, "The Counties of Maryland, Their Origin, Boundaries, and Election Districts," in Maryland Geological Survey General Report, Volume 6, Part V (Baltimore: The Johns Hopkins Press, 1906), original from Harvard University, (digitized Aug. 23, 2007, Goagle Books), pages 518-519.

From Frederick County's establishment in 1748 through the 1750s, patents for small tracts within the Upper Patuxent continued to be filed slowly. In the 1760s through 1790s, patents were filed at a more rapid pace, and a few tracts were 1,000 acres or larger. Some of the earliest Upper Patuxent patents in the newly established Frederick County were Star's Fancy¹⁹ (1749, 50 acres) and Meek's Delight ²⁰ (1749, 50 acres), both in the southern portion along Long Corner Road south of Mullinix Mill Road. In the northern portion of the Upper Patuxent, early tracts in the newly minted Frederick County include Hobb's Purchase ²¹ (1750, 319 acres) and Dickerson's Chance ²² (1754, 50 acres). One of the larger, later tracts was Pleasant Plains of Damascus ²³ (1774, 1,101 acres), located near the junction of Mullinix Mill Road and Long Corner Road and running to the present-day Damascus. The single largest tract was Prospect Hill²⁴ (1796, 3,008 acres), which extended into then Anne Arundel County and ran along the Patuxent River from the area north of Clagettsville to Mullinix Mill Road.

By about 1800, most land within the Upper Patuxent had been patented, and new patents were generally resurveys combining older grants and correcting boundary errors. Patents in the Upper Patuxent were filed by persons of both wealthy and modest means, and most of the tracts had fewer than 300 acres.

Farming Practices

Tobacco

Tobacco figures prominently in the settlement and history of both Montgomery County and the Upper Patuxent. The County's first European settlers were English planters from the Chesapeake who arrived in the early 1700s seeking new and cheaper lands for tobacco cultivation.²⁵ These planters found the County's moisture-retaining silt-loam soils well suited for growing certain varieties of tobacco. They quickly established plantations, first along the region's rivers and streams and then throughout the County. Landowning opportunities were limited since large land tracts were owned by speculators, and tobacco planters farmed the land primarily as tenants. Rather than invest in permanent buildings, they instead invested in transportable labor—slavery—to help control the costs of producing tobacco, which was a labor-intensive crop.²⁶ Through the 1700s, tobacco was Maryland's main cash crop.

By the mid-1700s, tobacco had become an integral part of Montgomery's economy: tobacco merchants from Glasgow and Whitehaven had set up stores on the upper Potomac to sell local tobacco to the French; tobacco inspection warehouses were established in Georgetown and Bladensburg in Prince George's County to ensure quality control and allow local planters to compete with Virginian planters across the Potomac; and tobacco became a common form of currency, as attested to by the bill of sale and deeds found in County land records.²⁷

The importance of tobacco to Montgomery County is clearly evidenced from the Tax Assessment schedules of 1783. In that year, the Assessment shows that there were 607 tobacco barns in Montgomery County. They were



¹⁹ Stars Fancy, 50 acres, to William Star, Patented Certificate 4524, patented September 18, 1749, MSAS 1197-4948, at www.plats.net in Frederick County Circuit Court Land Surveys and Condominium Plats.

²⁰ Meeks Delight, 50 Acres, to Jacob Meeks, Potented Certificate 2565-109, patented May, 4, 1749, MSAS 1197-2849 ot www.plats.net in Frederick County Circuit Court Land Surveys and Condominium Plats.

²¹ Hobbs Purchase, 319 Acres, to John Hobbs, Patented Certificate 1941, patented June 21, 1750, MSA S 1197-2007, at www.plots.net in Frederick County Circuit Court Lond Survey Subdivision, and Condominium Plats. Hobbs Purchase included part of whot is now Montgomery County just north of 15/5 Molesworth-Burdette Farm, and part of Howard County. Hobbs Purchase was a resurvey of Bush Creek Hill.

²² Dickersons Chance, 50 Acres, to John Dickerson, Patented Certificate 1114, MSAS 1197-1178, at www.plats.net in Frederick County Circuit Court Land Surveys and Condominium Plats.

²³ Pleasont Plains of Damascus, 1101 ocres, to Matthew Pigman, Patented Certificate 3067, patented April 13, 1774, MSA S 1197-3484, at www.plats.net, in Frederick County Circuit Court Land Surveys and Condominium Plats.

 ²⁴ Prospect Hill, 3008 acres, ta Thomas Snowden and Charles Warfield, Patented Certificate 1228, patented October 81, 1796, MSA S 1189-1298, at www. plats.net, Anne Arundel Circuit Court Land Surveys and Condominim Plats.
 ²⁵ Cavicchi [Kelly], Clare, Places from the Past: The Tradition of Gardez Bien in Montgomery County, Maryland (Silver Spring, Maryland; Maryland-National

²⁵ Cavicchi [Keily], Clare, Places from the Past: The Tradition of Gardez Bien in Montgomery County, Maryland (Silver Spring, Maryland: Maryland-National Park and Planning Commission, 2001), pages 5-6.

²⁶ Barnett, "Tobacco, Planters, Tenants, and Slaves: A Portrait of Montgomery County in 1783," in Maryland Historical Magazine, Volume 89, No. 2, Summer 1994, page 190.

²⁷ MacMaster, Richard K. and Ray Eldon Hiebert, A Grateful Remembrance: The Story of Montgomery County, Maryland (Rockville, Maryland: Montgomery County Government and the Montgomery County Historical Society, 1976), pages 13-14.

log or frame and evenly distributed throughout the County's five tax districts. They were about the same size as dwelling houses, the only buildings more numerous than tobacco barns that year.²⁸

By 1790, fully one quarter of the United States' tobacco exports came from Maryland, and one-fifth of that from Montgomery County.²⁹ However, reliance on tobacco proved problematic and led to new directions for the County. By the early 1800s tobacco monoculture had severely depleted the County's soils. Tobacco also was an unreliable cash crop: prices were depressed from the mid-1790s to the 1840s with only two rallies, once in the postwar years after 1815 and once for a period in the 1830s.³⁰ Tobacco planters began to move out of the County to fresh lands in the south and west, and farms were abandoned.

Farming practices in Montgomery County and the Upper Patuxent diversified starting in the 1830s. Despite these changes, tobacco held on in the County's upper reaches. By 1850, one third of the farmers in the Cracklin District and three quarters of those in the Clarksburg District were still planting tobacco, versus only three percent of the farmers in Berry's District (the lower eastern portion of the County).³¹ By 1879, tobacco was still being produced by farms in the Clarksburg, Cracklin, and northern Mechanicsville District—i.e., around the towns of Olney, Laytonsville, Hyattstown, Goshen, Germantown, Gaithersburg, Dickerson, Dawsonville, Darnestown, Damascus, Clarksburg, and Cedar Grove—but not in other places in the Clagett-Brandenburg Farm (15/16) until the 1930s, when price drops no longer justified the labor. The area around Clarksburg, Damascus, and the Upper Patuxent became the County's last stronghold for tobacco. Tobacco was still planted there up until the 1980s by a few farmers, then production stopped.³³ Recently, two farmers in the Clarksburg area started planting small amounts of tobacco again.³⁴

Tobacco's heyday has come to an end both in Maryland and Montgomery County. In 2001, the state offered a buyout to Maryland's tobacco farmers in return for growers agreeing never to plant tobacco again. Many farmers took the offer.³⁵ In 2009, the General Assembly voted unanimously to abolish the State Tobacco Authority, which was established in the 1940s to conduct auctions at warehouses so that farmers could get the best prices for their tobacco crops. The last tobacco warehouse was in Hughesville, Maryland, and the last auction took place in 2006.³⁶ The remaining tobacco house in the Upper Patuxent is no longer in use today. Farm statistics tell the tale of tobacco's demise in Montgomery County: in 1850, the County produced 426,995 pounds of tobacco, in 1945, 70,112 pounds, and in 1997, none.³⁷

Diversified Grain Farming

Montgomery County's tobacco monoculture reached its low ebb about 1830. In response, Quakers in Sandy Spring started experimenting with scientific farming methods and helped introduce new farming tools, techniques, and fertilizers. They also formed the first agricultural societies to help disseminate farming knowledge.³⁸

Farmers of German and Scots-Irish descent started moving down from Pennsylvania and Frederick, bringing with them a more diversified and sustainable agriculture. Slowly wheat and grains began to replace tobacco



²⁸ The Tax Assessment of 1783 was commissioned by the Maryland State Legisloture to levy taxes on the counties to help defray Revolutionary War costs. The Assessment collected information about the soil and land, housing, farm improvements, slaves, demographics, and wealth. See MSA ¬S-1161 and Bornett, op.cit, page 185, 189, 190. Barnett asserts that the tobacco houses were of log or frame, apparently based on the 1783 Assessment. However, there are no known frame tobacco houses in Montgomery County.

²⁹ MacMaster and Hiebert, op. cit., page 116, citing Edward C. Papenfuse, In Pursuit of Profit (Boltimore, Maryland: Johns Hopkins University Press, 1969), page 217, and G. Melvin Herndon, William Totham and the Culture of Tobacco (Miami, Florido: University of Miami Press, 1969), page 200. ³⁰ Ibid.

³¹ MacMaster and Hiebert, op. cit., page 125.

³² T.H.S. Boyd, The History of Montgomery County Maryland (Westminster, Maryland: Heritage Books, Inc., 2001; originally published in Clorksburg, Maryland, 1879), pages 119 – 144.

³³ Telephone conversation with Jeremy Criss, Montgomery County Department of Economic Development, Agricultural Services Division, June 24, 2009; telephone conversation with Douglas Tregoning, University of Moryland College of Agriculture and Natural Resources Moryland Cooperative Extension, July 1, 2009.

³⁴ Ibid.

³⁵ National Trust for Historic Preservation, "11 Most Endangered – Tobacco Barns of Southern Maryland" at http://www.preservationnation.org/travel-andsites/sites/southern-region/, retrieved June 25,2009. See also Cecil H. Yancy Jr., "Buyout Brings Changes to Maryland Farm Landscope," Southeast Farm Press, April 9, 2004, at http://southeastformpress.com/new/moryland-buyout/, retrieved July 3, 2009.

³⁶ Christy Goodmon, "Demise of Tobocco Agency Closes Chapter in History," The Washington Post, April 16, 2009.

³⁷ United States Department of Agriculture National Agricultural Statistics Service, The Census of Agriculture: 1850, 1950, 1997, at http://www.agcensus. usda.gov/About_the_Census/index.asp.

³⁸ Boyd, op. cit., pages 119-129.

as the predominant crops, and more fruit trees and livestock were introduced. Family-operated farms replaced forms dependent on slave labor. Grist, cider, and saw mills were erected to serve the needs of the new farming community. By the early 1900s, large multi-purpose bank barns had become common features in the land-scope.³⁹

Dairy Farming

By the late 1800s, forming advances greatly increased the soil productivity of the County's small farms. These advances included better crop rotation, deeper plowing, cheaper and more widespread use of fertilizers, and use of steam powered planting and harvesting machinery. Nevertheless, small farmers in Montgomery County and the Upper Patuxent faced increasing competition from large wheat and cattle producers in the American west. Local farmers lost their markets, were eventually paid not to grow wheat, and mills declined. In the 1920s, new advances allowed Montgomery's small farmers to move into doiry farming. These advances included road improvements, refrigerated trucks and railcars, and building technologies that enabled the construction of economical and sanitary dairy facilities.⁴⁰ The gambrel-roofed dairy barn with attached milkhouse became the newest barn to enter the londscope. By 1954, there were 306 dairy farms in the County.⁴¹ Dairy farming in the County declined thereafter, as herds were reduced by disease in the 1950s. Skyrocketing land values in the 1960s and a federal buyout of dairy farms in the 1980s also encouraged farmers to sell their land and herds and get out of dairy farming.⁴²

Current Farming Practices

Today, Montgomery County's farm economy includes major crops of corn, wheat, hay, and saybeans.⁴³ The equine industry plays an increasing role. Horse lessons, boarding, and training are provided at Ridgefield, the site of the Alfred Baker House (15/4). One of the County's last five operating dairy farms may be found at the Calonel Lyde Griffith/Merhle Warfield Farm (15/27), now known as Babble Brooke Farm. The Molesworth-Burdette Farm (15/5), now known as Rock Hill Orchard, produces flowers, fruit, and vegetables and has a pick-your-own operation and farm market. The Captain Clagett-Hilton Farm (15/9), now known as Dusty Hill Farm, produces beef, hay, and straw.



15/9 Captain Clagett-Hilton Farm, 28055 Ridge Road

³⁹ Covicchi [Kelly], op cit., pages 9–10 See also Robert J Brugger, Maryland: a Middle Temperament 1634 – 1980 (Baltimore: The Johns Hopkins University Press, 1988), page 69.

⁴⁰ Andrea Rebook, Monigomery County in the Early Twentieth Century: A Study of Historical and Architectural Themes, campleted for the Mantgamery County Historic Prospiration Commission and the Maryland Historical Trust, Silver Spring Maryland, December 1987, pages 1-2 in the chapter "Twentieth Century Barns in Montgamery County."

⁴¹ Montgomery County Department of Economic Development – Agricultural Services, Farm Characteristics – Montgomery Caunty – 1949 - 2007, retrieved August 6, 2010 fram http://www.montgomerycountymd.gov/cantent/ded/agservices/pdflHes/agdata1949-2007 pdf

¹² Rebeck, op cit, poge 7.

⁴³ Montgomery County Department of Economic Development – Agricultural Services, Agricultural Fact Sheet for Mantgomery County Maryland, December 2009, retneved August 6, 2010 from http://www.montgomerycountymd.gav/agstmpl.asp?url=/Content/DED/AgServices/aglacts.asp

Settlement Patterns

Farming practices influenced settlement patterns. The 18th century settlement patterns of the Upper Patuxent reflect the predominance of tobacco, and 19th and 20th century settlement patterns reflect a diversified agricultural economy.

18th Century

In the second half of the 1700s, as patents were filed in the Upper Patuxent and land became available for purchase and rent, planters from southern Maryland slowly arrived to take up tobacco forming. Planters had been reluctant to take up this backcountry land because it was hilly, remote, and had poor access to markets and tobacco inspection warehouses. Those who came lived hardscrabble lives. They farmed small tracts, lived in one or two-room log dwellings, and built most of their outbuildings of log as well. The few slaves they had also lived in simple log dwellings near the planter's own dwelling. Roads were primitive and few. Bridle paths, ridgelines, native trails, and rivers functioned as travel corridors as the road network developed. When roads were laid, they often ron along ridgelines. Dwelling houses were originally oriented toward rivers, reflecting their importance in daily life. This orientation continued through the Civil War. Farmsteads were isolated from ane another.

There are few buildings and structures left in the Upper Patuxent from the second half of the 1700s and few records of residents. Many residents were tenant formers, and their leases were private matters between individuals, not recorded for posterity. Three of the earliest known farmers in the Upper Patuxent are William, Ezekiel, and Jacob Moxley, the three sons of Nehemiah Moxley of Elk Ridge (then in Anne Arundel County, now in Howard County).⁴⁴ Nehemiah purchased part of Friendship for his sons in 1783. Friendship (10/1), a farm on the west side of Kemptown Road at its junction with Ridge Road probably dates from that time and has been in the possession of William Moxley and his descendants for eight generations.

19th and Early 20th Century

In the 19th and 20th centuries, as farming practices evolved to include grains and dairy farming and new industries were introduced, settlement patterns became more camplex. New elements were added to the land-scape. The settlement patterns of this era are strongly in evidence today. The various elements of the 19th and 20th century landscape and their siting are described in sections below.

Industry

Mills

Mills, established along major waterways, acted as local landmarks and community gathering places, especially before villages or towns had developed. The earliest mill in the Upper Patuxent area was Pigman's Mill, which opened on the Patuxent River in the late 1790s. Later known as Marshberger's Mill, it became a boundary point for the Cracklin District, a new election district laid out in 1821. **Mullinix Mill (15/14)** was built in the 1870s, prabably on or near the same site. The operation included a grist mill, saw mill, and cider mill and served people from Laytonsville, Damascus, and Gaithersburg. Mullinix Store (15/14), which included a post office, was built nearby on Mullinix Mill Road and operated until the 1930s. Harold Mullinix, Sr. remembered that in the early 1900s, the store was busier than the shops in Damascus at Christmastime. The mill burned down in 1913 and the store in April 2000. The other known mill in the Upper Patuxent area was Duval's Saw and Grist Mill, shown on the 1865 Martenet and Bond Map, flanking both sides of the Patuxent River near the **Colonel Lyde Griffith/Merble Warfield Farm (15/27)**. Little is known about this mill operation.

Steam engines helped spell the end of mills. However, on the Fahrney Branch, a wormweed mill (10/4) was built in 1939 that used a steam engine. This mill was located on the John Moxley Farm (10/3) on Kemptown Road. This mill was still in use in 1978, but no longer stands.



⁴⁴ Allie May Moxley Buxton, Nehemiah Maxley. His Clagettsville Sons and Their Descendants (BookCrafiers Chelseo, Michigan, 1989).

Blacksmiths

As the road network developed through the 1800s and early 1900s, blacksmiths located themselves at key junctions to serve travelers. Early maps indicate there were blacksmith shops at Penn Shop Road and Ridge Road, Kemptown Road and Ridge Road in Clagettsville, in Damascus, and at Domascus Road and Laytonsville Road. Local tradition holds that the Hipsley-Hawkins property at 24220 Laytonsville Road included the blocksmith shop of this last junction (within the Etchison Historic District (15/29)).

Chrome Mining

In the 1830s, serpentine deposits were discovered around Etchison, and chrome mines were opened on the property of Colonel Lyde Griffith (15/27). Chrome mines were eventually also opened on a confronting property on the south side of Damascus Rood. This episode in the Upper Patuxent's history is commemorated in the name of the nearby Chrome Mine Road.

Communities

Many Upper Patuxent communities grew around well-travelled intersections. Etchison (15/29), once known as Ragtown, is a good example of a crossroads community. By the 1880s, Etchison had a blacksmith shop, church, one-room schoolhouse, stores, a post office in one of the stores, and residences. Clagettsville (15/8) was a kinship community largely populated by Moxley and Easton families that developed around the Montgomery Chapel Methodist Protestant Church (15/8-1 and 15/8), a blocksmith shop, stores, one-room schoolhouse, and a post office. The histories of Clagettsville and Etchisan are discussed in more detail later in this document. The small community of Mullinix Mill developed around a mill and a store with a post office. A community named Bootjack developed around a store of the same name at Long Corner Road and Damascus Road. This store no longer stands. Bootjack took its name from the triangular intersection, shaped like the old-fashioned bootjacks used to help people remove their boots. Just autside the Upper Patuxent, in the settlement that became Damoscus, James Whiffing had a dwelling, store, blacksmith shop, and stables on the site by 1814.



Linear village form with surrounding farmland, Clagettsville (Pictometry, 2008)



Dwelling lots in these communities were carved from farmland that lined the street. Communities developed a linear form, with open farmland as the backdrop. Extensive kinship ties developed as family members lived side-by-side for generations, building new dwellings as needed in favored local styles of the time. Linear villages typify Montgomery's up-County rural communities.

Friendship is another community within the Upper Patuxent. Located to the south of Clagettsville and centered near Holsey Road and Ridge Road, it exhibits the linear form described above. Named for **Friendship** (10/1), the form to the north, it had its origins as a black community. One of its earliest dwellings, perhops dating to the 1830s, is the Inez Zeigler McAbee House (15/116) on Holsey Road. Tradition holds that this dwelling was built on land conveyed in 1835 to John Holsey, a black former, by Asbury Mullinix, once a major slaveholder on Long Carner Road. The Holseys and other African Americans who settled in the vicinity were known to be slaves on the Asbury Mullinix plantation (15/11). Friendship also includes Friendship Church (15/115) on Ridge Road, with graves dating to 1885. The community was once also known as Rozorblade.

Another African-American community was Moxleyville (10/2), also known as Zeiglertown, located northwest of Clagettsville on the north side of Moxley Road. Moxleyville's log dwelling houses were built in a hollow off the road, at various angles to one another, on steeply sloped, abviously less preferable lots. These buildings no longer stand. Members of the Zeigler family were known to have lived live there, later moving to Friendship. Giles Easton and Miles Smith conveyed land to Dock and Sarah Zeigler in 1884. Moxleyville also may have been a community of freed sloves.



Log House, Moxleyville (10/2), c1970, removed from the Locational Atlas

Schools, Churches, and Stores

Schools, churches, and stores occupied various types of sites. Schools and churches were prominently sited in the landscape. Some one-room schoolhouses were located within crossraads communities, though not on the most prominent corner sites. Examples include the Ragtown School (later called Etchison School) in Etchison, an unnamed "colored" school in Etchison whose exact location is unknown, and the Clagettsville School (for white children) in Clagettsville. Another example is the African-American school in Friendship, known at various times as the Razorblade, Friendship, or Clagettsville School. This school was located diagonally across the street from and south of Friendship Church. Children in Friendship could not attend the nearby school in Clagettsville due to segregation. None of these schools remain. Some schools stood alone on whatever lots generous formers would provide, often sited on hillcrests for prominent visibility. Examples include the Mt. Lebanon School (15/117), now a residence at the bend of Mullinix Mill Road. Mt. Radnor School stood slightly outside of Planning Area 15, south of Friendship and at the bend of Ridge Road where it intersects Gue Road, in Planning Area 11.





Original Etchison Store, built c1876



Mullinix Store, which was operating by the early 1900s



Churches located at crossroads include

Montgomery Chapel Methodist Protestant Church (15/8-1 and 15/8) and the Mt. Tabor Methodist Episcopal Church (15/29-1). Other churches were located on individual lots distant from town, often on a hill or at a visible spot. Exomples include the Mt. Lebonon Methodist Protestant Church (15/20), situated on a rise at a bend in Damascus Road, and the old Mt. Lebonon Methodist Episcopol Church, no longer standing, situated at a bend ond on a rise on Mullinix Mill Road. The latter church was once known as Benton's Church and was the earliest church in the Upper Patuxent, dating from 1822. Brown's Chapel, a log building dating from the 1840s that no longer stands, was situated at a bend in road on Brown's Church Road, now within Patuxent State Park.

Stores were sometimes located at crossroads, such as in Etchison (15/29), but often were simply sited along the road among residences. Two stores in Clagettsville (15/8) along Kemptown Road are good examples: the Harvey Moxley Store at 28314 Kemptown Road and the Willie B. Moxley Store at 28416 Kemptown Road. Both have now been converted to residences.

In contrast to dwellings of the time, which were usually side-gabled, schools, stores, and churches in the Upper Patuxent usually exhibited a simple, one-and-a-half story front-gabled form through the 19th and early 20th centuries. Mt. Lebanon Methodist Protestant Church (15/20), Mt. Lebanon School (15/117) (now a residence), and the two stores on Kemptown Road mentioned above are examples. A front-gabled building at the corner of Ridge Road and Holsey Road may have been a store for the Friendship community. These front-gabled buildings were either log or frame. Log persisted as a building material into the early 19th century. Brown's Chapel (no longer standing) on Brown's Church Road was a good example of a front-gabled log building. Mt. Lebanon Methodist Episcopal Church, no longer standing, was a front-gabled log building covered by clapboard and eventually used as the first building for the Mt. Lebanon School. Two stores no longer standing, the Mullinix Store (15/14) and the original Etchison Store at the corner of Laytonsville and Damascus Roads in the Etchison Historic District (15/29), were frame front-gabled buildings with overshot roofs.

Mt. Lebanon Methodist Episcopal Church



Cemeteries

At first, farm families had family cemeteries within their properties, often marked by a grave of trees, and usually at some distance fram the farmstead. Some family markers have been observed within open farm fields. It is unknown whether they were originally planted in open fields or the trees have died or been removed. Grave markers sit in an open field at the John Moxley Farm (10/3). In the third quarter of the 19th century, as new church buildings were erected to replace older log structures, land was provided for adjacent cemeteries. Cemetery associations affiliated with the churches maintained the cemeteries, ensuring better care of graves. A slave cemetery was known to exist on the form at Friendship (10/1) in the woods to the rear of the house, separate from the Maxley family cemetery in an open field elsewhere on the farm. The graves in slave cemeteries were aften unmarked or the markers were af wood and disintegrated over time.

Farinsteads

Farmstead layouts in the Upper Potuxent remained fairly uniform throughout the 19th and early 20th centuries, as discussed below. New types of agricultural buildings were introduced as tobacco farming was supplemented by grain and livestock farming in the 19th and early 20th century and dairy farming in the second guarter of the 20th century. Farmsteads, i.e. the buildings and the immediately adjacent land, were often set far off the road where lot size allowed. Buildings and outbuildings were generally clustered within a three- to 10-acre area. The pre-Civil War dwelling house was oriented toward the stream that crossed the property. Past Civil War dwellings or additions to dwellings faced roads. Generally, the view of the dwelling house from the road was unimpeded by farm or domestic outbuildings. Trees often sheltered the dwelling house and domestic outbuildings.



Tombstones, John Moxley Farm (10/3)



Molesworth-Burdette Farm (15/5) with Ridge Road in the lower right

Domestic outbuildings such as dairy houses, smoke (or meat) houses, and summer kitchens were clustered near the dwelling house on the sides or rear, with their doors focing the dwelling house. This arrangement enabled easy surveillance. Chicken coops (poultry houses), woodsheds, and other miscellaneous small outbuildings were often clustered, usually farther from the dwelling house than the domestic outbuildings. Chicken coops hod a variety of orientations, perhaps to create the best lighting and temperature conditions for the birds. Few privies remain. The three observed were either freestanding or attached to poultry houses. The two privies attached at poultry houses were found at the **Molesworth-Burdette Farm (15/5)** and **Basil Warfield Farm (15/73)**. The first was wood, the second terracotta. The freestanding privy was found at the Walter and Ida Allnutt House at 6920 Damascus Rood in the **Etchison Historic District (15/29)** and located behind the dwelling house at some distance. This privy was reputed to have come from the Etchison School. Spring houses usually were located on the edge of a stream or pond. If the farm had a windmill that could pump water from the spring to the spring house, the spring house was located close to and facing the dwelling house.



Privy attached to chicken coop, Molesworth-Burdette Farm (15/5)



Spring House, Friendship (10/1)



Brandenburg Log Tobacco House (15/16)

Few tobacco barns or tobocco houses, as they were known locally, remain on farmsteads in the Upper Patuxent. Known examples were or are located close to the moin road, such as Brown's Tobacco House (15/7), no longer standing, on Ridge Road above Clagettsville. In the 1930s numerous tobacco houses were clustered around the intersection of Mullinix Mill Road and Long Corner Road. Tobacco barns were one of the few farm buildings not clustered near the dwelling house. A tobacco barn was usually a one-and-a-half story, gabled log structure with a steeply pitched roof, daubing and chinking between logs, a low rectangular entrance on one side, and multiple levels of interior cross poles on which to hang laths or spears of tobacco stalks. Fire was the most likely method of curing the tobacco leaves. Only a hondful of tobacco barns remain in the County, and only one in the Upper Potuxent-the Brandenburg Tobacco House on the Clagett-Brandenburg Farm (15/16). This barn is the County's finest standing of a tobacco house and is situated right on Mullinix Mill Road.

Bank barns were given pride of place on the farmstead. They were built on a monumental scale previously unknown and usually were prominently situated to the side of the house and within clear view of road. An example, no longer standing, was the bank barn at the Becraft Farm (15/6). Bank barns became common features in the 19th century as grains and livestock replaced or supplemented tobacco. Built to be multi-purpose, bank barns had livestock stables on the lower levels and threshing floors, granaries, and lofts for hay and grain an the upper levels. If possible, they were bonked into hillsides to ollow a wagon to enter the upper level via a ramp, or a ramp was built up to allow entry. Existing bank barns may be found on many of the surveyed resources in the Upper Patuxent, including Friendship (10/1), the Molesworth-Burdette Farm (15/5), and the Shipley-Mullinix Farm (15/13). Corncribs and dual corncrib/aranaries usually sot within close proximity of the bank borns, as did corriage houses.

Dairy barns and associated milk houses were usually situated near bank barns. Dairy barns were built an level ground, with stables in the form of stanchions (posts) for dairy cattle on the ground floor and hay storage in the spacious loft above. These 20th century barns' large lofts under gambrel roofs were made possible by new self-supporting truss systems. They also featured concrete



blocks, a new building material from the 1920s. Concrete block could be hosed down and cleaned more easily than the old wood barns, allowing formers to meet improving sanitation r equirements. Silos are often found near the barns. The **Basil Warfield Farm (15/73)** shows this combination of bank born, dairy barn, milk house and silo, as does the **Warthan Day Farm (15/19)**. Both forms have terracotta silos, which are unusual in the Upper Potuxent.

Tenant houses were often located at a distance from the dwelling house and farmstead. At the **Shipley-Mullinix Farm** (15/13), the tenant house is located near a stream several hundred feet away from the main dwelling, and at the **Basil Warfield Farm** (15/73) the tenant house is on the far edge of the property, close to the road.

Although the Slave Census of 1867 indicates that there were slaves living in the Upper Patuxent region (e.g., on Caroline Etchison's farm, now known as the **Sarah Brandenburg Farm (15/17)**, no structures definitively documented as slave quarters were identified. In the upper County, slave quarters were usually located near the main dwelling house, sometimes in separate dwellings but often in the lofts of summer kitchens ond attached kitchen additions (e.g. at the Lewis-Otis Haines House (10/30) on Prices Distillery Road in Clarksburg). No evidence of these exists in the Upper Patuxent, possibly because by the Civil War, the community's strong Methodist roots made slavery less prevalent there.

A few of the Upper Patuxent farmsteads with a comprehensive array of domestic and agricultural outbuildings include Friendship (10/1), the Molesworth Burdette Farm (15/5), the Basil Warfield Farm (15/73), the Clagett-Brandenburg Farm and Tobacco House (15/16), and the Sarah Brandenburg Farm (15/17).

Transportation

The road and bridge network in the Upper Patuxent developed in response to settlement pressures to the north and the south. To the north, the Germans, Scots-Irish, Swiss, and English, who in the 1730s settled in the Monocacy Valley near what became Frederick Town, started pushing east and south toward the backcountry areas around what became New Market and the heads of the Patuxent and Patapsco Rivers. To the south, Chesapeake tobacco planters pushed north and west across the Patuxent in the search for still fertile tobacco lands. By the time Frederick County was established in 1748, these settlers required better access to courthouses, ports, lawmakers, mills, and markets. Public roads slowly developed to connect Frederick Town, Annapolis, and Baltimore.



Bank barn, Clagett-Brandenburg Farm (15/16)



Dairy barn, silos, bank barn, Basil Warfield Farm (15/73)



Form loyout, (15/73)



Tenant House, Shipley-Mullinix Form (15/13), c1970 (Mike Dwyer)



The Monocacy-Annapolis Road

Records show that by 1739, on east-west road developed north of the Upper Patuxent. The road connected the area around Monocacy Ford (near the site of Frederick Town) to present-day Poplar Springs through places now known as McKaig, New London, and Mt. Airy. This road was one of the earliest east-west roads in what became Frederick County.⁴⁵ Eventually known as the Monocacy-Annopolis Road, the road was south of present-day Old Baltimore Road.

Bucey's/Busey's Road

In the Upper Patuxent area, proximity to the Monocacy-Annapolis Road and other developing east-west roads meant access to Frederick Town to the west, the site of the new county courthouse, and access to Baltimore and the Patapsco River landing to the east. Elk Ridge Landing was a port tawn near Baltimore established in the 1750s. Tobacco planters could roll their hogsheads (barrels) of tobacco onto newly constructed whorves and directly into ships destined for overseas locations, allowing access to overseas markets that favored Moryland tobacco. The roads used for rolling hogsheads to markets were known as rolling roads.

Edward Busey, a corpenter, chose an advantageous site when he patented "Black Walnut Plains" above present-day Clagettsville. Records show that prior to the Revolutionary War, a road developed in that area connecting Frederick Town to Annapolis via the Upper Patuxent. This road branched south off the developing east-west roads to the north. A portion of the road connecting Frederick Town to Annapolis via the Upper Patuxent ran right in front of Busey's property and is currently referred to as Kemptown Road (Route 80). Court records from 1767 refer to Bucey's Road⁴⁰ and the name is repeated (under various spellings) in patent and deed records into the 1800s for properties near Kemptown Road. The road may have been named for Edward Busey, who for years was the only patent holder in this area. Bucey's Road is one of the earliest roads in Montgomery County, and one of its most important. It runs in part along Parr's Ridge and the Southeast Ridge.'

Busey was one of the signers of a 1742 petition requesting that Governor Bladen create a new county (Frederick) from the upper reaches of Prince George's County.⁴⁷ Busey patented Black Walnut Plains on October 27, 1748, a mere two months before the effective date of the act establishing Frederick County (December 10, 1748).⁴⁸ When he speculatively resurveyed Black Walnut Plains in 1757 to include 1,420 acres, he may have been ensuring control over the land where the noscent Frederick-Annopolis route was developing.

In 1774, an Act of the Maryland Assembly identified the road from Frederick Town to Annapolis as one of eight principal market roads in Anne Arundel, Baltimore, and Frederick Counties that needed improvement.⁴⁹ The road led from Annapolis to New Market, then through Monrovia, Kemptown, Clagettsville, Damascus, Etchison, Unity, and Sunshine to Green's Bridge over the Patuxent, following today's Kemptown Road (Route 80), Ridge Road (Route 27), Damascus Road (Route 108), New Hampshire Avenue (Route 650), and Green's Bridge Road.⁵⁰ Green's Bridge was one of two bridges over the Patuxent authorized by the March 1749 court.⁵¹

⁴⁵ Plat Map of Mullinix Mill Raad (west) at its junction with Darindscus Raad, showing ML Lebanan Meeting HouseRoad Plot and Cenificate, STS 3/221-223, November 13, 1847 (www.MdLandRec.net)

⁴⁶ Jaynie W. Payne, "Highlights of Early Damascus Areo History, Old Quoker Road, Bulfala Road," in The Montgomery County Story (Mantgomery County Historical Society: Vol. IX, No. 4, August 1966), page 6.

⁴⁷ Maryland State Papers No. 1, The Black Books, 3-9 (PortIolia); para 454 in the Calendar, as quoted in Tracey and Dern, op. cit., page 370. The petition signed by Edward Busey was dated October 16, 1742

⁴⁶ Further research is needed to determine if Edward Busey ever lived on Black Walnut Plains (are source indicates that the 1768 Frederick County Debt Books in the Maryland State Archives at MSA SC 2851 list Busey as occupant of both Black Walnut (100 acres) and Resurvey of Timberland (136 acres)). As a carpenter, Busey may have hoped to obtain work building the road from Frederick to Annopolis that ran in front of his lond. He may have hod experience: Maryland court records indicate lihat at the June 1749 term, an "Edward Bewsie" was authorized to build a bridge of Rack Creek, did so, and petitioned for more money because the bridge was longer than the expected, but his request was denied. See Schorf, op. cit., Volume 1, page 437 49. Archives of Maryland Online, Proceedings and Acts of the General Assembly, October 1773 to April 1774; Volume 64, Pages 394 to 401; Acr No. 21 An Act Relating to the Public Raads in Ann Arundle, Baltimore, and Frederick Counties; April 18, 1774 ; of http://aamol.net/000001/000064/htmi/ am64--394.html, retrieved May 24, 2011.

⁵⁰ Payne, op. cit , citing the State Road Commission Operating Report for the Fiscal Years 1957-58.

⁵¹ Richard Snowden III, also known as "the youngest" and the "Ironmaster" for his role in expanding the Snowden iron works in Prince George's County, petitioned for the construction of the two bridges—one over Richard Green's Ford and the other over Peter Murphy's Ford" They were the first two bridges over the Pativent and their 1749 date indicates how early the connecting road network was developing. Snowden may have needed the bridges to transport hardwoods to lue his ironworks. Though Green's Bridge is no longer in use, due to the construction of Triadelphia Dam, sections of it still flank the Pativern River north of Brighton Dam Road. See Scharf, op.cir., page 437.

The 1774 Act appointed Henry Ridgely as one of the supervisors of the portion of the Frederick-Annapolis route that ran east from the Patuxent River. In 1760, he patented the land that Edward Busey had resurveyed in 1757 (calling it Friendship), and hence Ridgely had control over both the northern portions of the Frederick-Annapolis route in the Upper Patuxent and the southern portions in Anne Arundel.

The road from Frederick Town to Annopolis appears to have been the only public road in the Upper Patuxent for many years. Quakers used it in the 1800s to travel from their settlements in Monrovia , which is northwest of the Upper Patuxent, to Quaker settlements in Anne Arundel and southeast to Annapolis. The road became known as the Quaker Road in the 1800s and later, the Old Quaker Road. Petitions were made in the 1820s to make it a toll road.

Turnpikes and Railroads

The east-west roads to the north of the Upper Potuxent saw heavy use and by the early 1800s had become rutted, flooded, and at times impassable. Increasingly frustrated, residents submitted petitions demonding road improvements. In 1804, the Maryland General Assembly authorized creation of a series of public turnpikes, including the Frederick-Baltimore Turnpike. By 1830, both the Frederick-Baltimore Turnpike and the B&O Railroad ran through Mt. Airy, a new settlement on Parr's Ridge. The Frederick-Baltimore Turnpike, vio other new state turnpikes, ultimately connected to the National Road from Cumberland to Ohio. The B&O Railroad olso ultimately ran to Ohio. Both these routes, located north of the Upper Potuxent area, were constructed to enhance Baltimore's viability as o part for goods fram America's interior. The National Road was the notion's first federal highway and the first road to use the new MacAdom surfacing.

Secondary Roads

Secondary roads were established in the Upper Patuxent as the population and economy grew and residents required access to new turnpikes and railroads.

The Buffalo Road (1829) (Upper Ridge Road) was part of a proposed federal route linking Buffalo, New York to New Orleans via Washington D.C.⁵² The federal government never built the route, but Maryland built its portion. In Maryland, the Buffalo Road ran north from the junction of today's Kemptawn Road (Route 80) and Ridge Road (Route 27) in Clagettsville, then along the upper portion of today's Ridge Road (Route 27) in the Upper Potuxent, through Mt. Airy, and on to Westminster in Carroll Caunty. The Buffalo

figure 2, Plat Map of Mullinix Mill Road and Damascus Road	
"Meeting House Lot"	
"Lebanon Meeting House"	
"The Road from Damascus	
ليو الم	Plat map of Mullinix
"Duvall's House"	Mill Road (west) at its junction with
	Damascus Road,
	showing
. Processilves . I & ISA. "	Mt. Lebanon Meeting House.

⁵² Payne, op. cil , page 8.

Road became an important north-south road within Maryland, connecting farmers and mills to Mt. Airy's new railroad depot and turnpike. Today, a portion of the road dividing Frederick and Corroll County north of Mt. Airy is still colled the Buffalo Road.

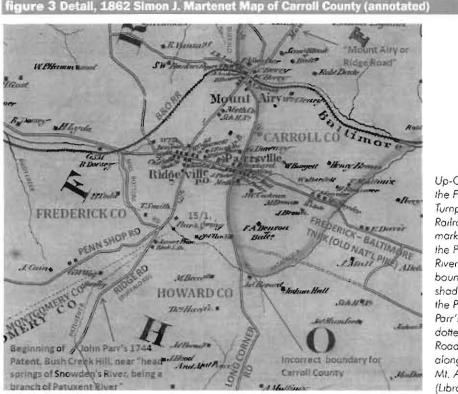
Long Corner Road (1834) connected Damascus Road to Mt. Airy and the B&O Railroad terminus through today's Mullinix Mill area and Howard County (then Anne Arundel County).⁵³

The western portion of Mullinix Mill Road (1847) provided access from Mt. Lebanon Methodist Episcopol Church (15/117) to Damascus Road.⁵⁴ Church-going petitioners complained that carriages could not pass on the narrow lane that then existed. The eastern portion of Mullinix Mill Road (1869) was authorized to allow "free access from one county to another, access to mills on the Patuxent River now building, and to allow church attendance without inconvenience."⁵⁵

Halterman Road (shown on the 1865 Martenet and Bond map) allowed occess to Duvall's Saw and Grist Mill. Rickard's Ford Road, now known as Hipsley Mill Road (1870), was built because petitioners had "no means of getting to or from Warfield's Mill (known in the 1880s as Hipsley Mill) in Howard County except over a very hilly private road."³⁶

Annapolis Rock Road was one of the last roads built, outhorized in 1927.57

The portion of Ridge Road (Route 27) from Domascus to Frederick Road (Route 355) was not authorized until 1865,⁵⁸ and thus for many years, the Upper Patuxent had less access to the Montgomery County seat of government in Rockville than it did to Frederick Town, Annapolis, and Baltimore. Upper Potuxent tobocco was shipped via railroad to Baltimore rather than to Georgetown.



Up-County roads leading to the Frederick-Baltimore Turnpike and the B&O Railroad, and local springs marking the headwaters of the Patapsco and Patuxent Rivers The Carroll County boundary is incorrectly shaded and should run along the Patapsco River west to Parr's Spring, following the dotted line to Ridge (Buffalo) Road and then running north along the road through MI. Airy. (Library of Congress)

33 Road Plat and Certificate, BS6/542, Montgomery County Land Records, at www.MdLandRec.net.

- ⁵⁴ Road Plat and Certificate, STS 3/221, Manigamery County Land Records, at www.MalandRec.net.
- ⁵⁵ Road Plot and Certificate, EBP 6/629, Montgomery County Land Records, at www.MdLandRec.net.
- ⁵⁶ Road Plot and Certificate, EBP 7/493, Montgomery County Land Records, at www.MdLandRec.net.

⁵⁷ Great Meadows, Patuxent River, Plat 368, to Duvall, Griffith, Mullinix, Snyder, and James F. Hilton, December 22, 1927, MSA 5 1249-8181, at www. plat.net in Mantgamery County Circuit Court Land Survey, Subdivision, and Condominium Plats.

⁵⁸ Payne, op. cit., page 6.

Road improvements

Despite the Upper Patuxent's proximity to the B&O and the Frederick-Baltimore Turnpike, a 1912 survey noted that the Damascus region had very poor, unpaved, hilly roads and the worst access in the County to markets.⁵⁹ In 1914, the State started a program to connect counties with the port city of Baltimore. The program could not pave roads in incorporated towns. The incorporation of Damascus was dissolved to make way for the paving of Ridge Road (Route 27). This road connected to the Frederick-Baltimore Turnpike. The Ridge Road/Frederick-Baltimore Turnpike corridor was the first paved route between Washington and Frederick.

Construction of paved roads had a great impact on local residents. Motie Cuthbertson, a former owner of Four Counties Farm at Parr's Spring (15/1), now deceased, remembered,

In 1910, '11, '12, a blacktop road was put in from Damascus out past the house [now Route 27/ Ridge Road, once the Old Buffalo Road]. The water they used to put the road in was pumped from Parr's Spring by a gasoline engine. The road was built by immigrant labor, mostly Phillippinos and Italians. My father permitted the builders to put up shacks in the woods for the employees... Before Damascus put in the blacktop in the early 1900s, it was just a mudhole. There was a wooden boardwalk instead of a sidewalk. As soon as roads were completed from the District of Columbia, people who worked in the government came out to live because Damascus was so well-liked...We got electricity about 1913 or '14. The poles that run the wires from Damascus to Mt. Airy were taken off this farm.⁶⁰

Once roads were paved, access to markets improved. In the mid 1920s, Damascus Road was paved. Dairy farms developed in the Upper Patuxent in the 1920s and 1930s because milk could be shipped in a timely manner by refrigerated truck on improved roads. In 1932, local Clagettsville farm women, along with others, started the Montgomery Farm Women's Cooperative and have been driving their produce and goods to this historically-designated market in down-County Bethesda ever since. Damascus, just outside of the Upper Patuxent, thrived.

Within four years of Henry Ford's introduction of his Model T in 1908, there were one million registered cars in the country. By 1930, one in every five County residents owned a car. By around 1920, Hamilton Deets Warfield opened a service station in Clagettsville and soon expanded it to become the area's first Chevrolet dealership. He later moved it to Damascus and owned it for 56 years. Damascus Chevrolet still exists.⁴¹

Farmers continued to use horse-drawn wagons until about 1920, when motor trucks were generally available. When Mt. Lebanon School (15/117) was closed in 1934, J.H. Mullinix used a horse-drawn wagon as a school bus to bring children along Mullinix Mill Road to Damascus Road, where they waited for the school bus to bring them to the new school in Damascus. It was a commercial route: he charged the children a fee. Jeremiah Brandenburg remembers riding on the horse-drawn wagon, which was restored in the 1980s and is featured in many Damascus area celebrations.

Upper Patuxent Area Historic Resources planning board draft



27

⁵⁹ A Rural Survey in Maryland, Department of Church and County Life of Board of Home Missionaries of the Presbyterian Church in the USA, Warren H. Wilson, Superintendent, 1912.

⁶⁰ Emily Isberg, Sentine! Staff Writer, "Motie Cuthbertson Remembers 'Good Old Days' at Four Counties Farm," Sentinel, February 2, 1980.

⁶¹ William Neale Hurley, Our Maryland Heritage: The Warfield Families (Westminster, Maryland: Heritage Books, 1991), page 135. Telephone conversations and interview with Allie Mae Moxley Buxton, 2008, by Sandra Youla/M-NCPPC.

Methodism

Methodism was a strong cultural and religious influence in the Upper Patuxent in the 19th and early 20th centuries. The only known churches from this era were Methodist Protestant or Methodist Episcopal churches.

The Upper Patuxent's Methodist character may be explained by its proximity to New Windsor and Baltimore, key sites in the establishment of Methodism in America. John Wesley, an English clergyman, helped establish a revival movement within the Church of England in the mid 1700s that stressed methodical and disciplined cultivation of the Christian life.⁶² Robert Strawbridge, an Irish immigrant to Maryland, established the first Methodist class in America in 1760 in his home near New Windsor in Carroll County (then Frederick).⁶³ Strawbridge's home was only about twelve miles north of the Upper Patuxent. Strawbridge traveled and preached widely, and was influential in establishing Methodism in Maryland and Virginia. By 1764, he had established near his home a log meeting house, which may be the first Methodist church in America. The meeting house was located near Route 407 (Marston Road) on a private farm near the junction of the Pipe Creek and Sam's Creek tributaries.⁶⁴

Baltimore witnessed the births of both the Methodist Episcopal Church in 1784, with the Reverend Francis Asbury as its superintendent and bishop, and the Methodist Protestant Church in 1828. The Methodist Protestant Church was established after the Methodist Episcopal Church expelled many of its members, including a contingent from Maryland of thirteen clergy and twenty-two laity, who sought democratic reforms of church governance.⁶⁵

One of the first Methodist Protestant churches in the vicinity of the Upper Patuxent area was the Providence Methodist Protestant Church, in Kemptown, which is in Frederick County just over county line. The church was established in 1836 by many individuals living in the Upper Patuxent area. One of its members, Alfred Baker, became a Methodist Protestant minister and circuit rider by 1841. For over 40 years, he travelled to preach the gospel while his wife, Louisa Moxley, stayed home to run their farm in the Upper Patuxent. The wives of circuit riders were known as circuit widows because of the long periods they were separated from their husbands, and they relied on their kin to help farm. The Alfred Baker House (15/4) is located on Kemptown Road, adjoining a parcel to the southeast that that was once part of his farm. This parcel comes off the old Black Walnut Plains, the earliest land patent in the Clagettsville area. There are no other known farm dwelling houses of Methodist circuit ministers in Montgomery County.

Methodist churches in the Upper Patuxent in the 19th and early 20th centuries included Benton's Church (1822) on Mullinix Mill Road, later known as the Mt. Lebanon Methodist Episcopal Church (now demolished, on the site of 15/117); forerunner of the Damascus Methodist Episcopal Church (now Damascus United Methodist); Brown's Chapel (non-denominational when started in the 1846 but Methodist Protestant by 1860, no longer standing); Montgomery Chapel Methodist Protestant Chapel (15/8-1 and In 15/8) (original building 1871, replaced 1901), the successor church to Brown's Chapel; Mt. Tabor Methodist Episcopal Church (15/29-1) (original building 1881, new 1914, both still standing); Friendship Church (15/115)(original late 1800s, replaced 1901), an African-American congregation; and Mt. Lebanon Methodist Protestant Church (15/20) (1901).

Just to the north of the Upper Patuxent was Providence Methodist Protestant Church (1836), in Kemptown in Frederick. Just to the east of the Upper Patuxent on Long Corner Road in Howard County was Howard Chapel Methodist Protestant Church (original 1860s-1870s, replaced 1884), which split from Brown's Chapel in the 1860s, and which many residents of the Mullinix Mill/Long Corner area attended. The reason for their separation was unknown, but perhaps it was over disagreements about slavery. The 1867-1868 Slave Census for Montgomery County shows more slaveholding in the Long Corner area than in the Clagettsville area as of November 1, 1864.⁶⁶

⁶³ See the website for the Strawbridge Shrine at http://www.strawbridgeshrine.org/.

⁶² For a brief history of Methodism in America, see website for the United Methodist Church at http://www.umc.org/site/c.lwL4KnN1LtH/b.1720691/k. B5CB/History_Our_Story.htm.

⁶⁴ Ibid. Today the log meeting house has been recreated on the site of the Strawbridge Shrine in New Windsor.

⁶⁵ John Paris, History of the Methodist Protestont Church (Baltimore: Sherwood ond Company, 1844), pages 343, 344. Archives of Maryland Online, ⁶⁶ Slavery Commission, Vol. 812 Montgomery County Slave Statistics, 1867-1868, at http://aomol.net/html/commission.html, at the Maryland State Archives (source: Montgomery County Commissioner of Slave Statistics, MSA CM 750-1, Accession No.: CR 12255-2); also at Montgomery County Historical Society.

Architecture

Architecture in the Upper Patuxent shows both Germanic and English Tidewater influences. Residents' long-standing preference for log tobacco houses may show the sway of log-building traditions introduced to the colonies by German and Swedish settlers in Pennsylvania and Delaware, who moved to the Monocacy Valley in the 1730s. Banked architecture, including bank barns and houses banked into hillsides with two-story front porches are German building types, as are houses built with two front doors. Dwellings with overshot roofs, such as the Etchison-Warfield House (14/3), are a Tidewater tradition.

Architecture for most of the 19th century in the Upper Patuxent was local and vernacular. Houses were built by carpenters, not by architects designing according to the formal rules and principles of national styles. Not until the late 19th and early 20th centuries did Upper Patuxent residents start to show awareness of national building trends, and even then, many preferred traditional local styles. The vernacular preferences of 19th century Upper Potuxent residents may be seen in the popular dwelling house types of the time.

The Log House, typically one-story with one or two raoms, or two stories with one room over one room. Log dwellings often were eventually covered in clapboard and adjoined by wings, which at times obscured the original log section. The Etchison-Warfield Log House (14/3), opposite the **Basil Warfield Farm (15/73)**, is a fine exomple of a Tidewater-influenced log house, with a front roof extension.

The Side-Gabled House, a two-story, frame dwelling with side-gabled roof, typically three bays wide. The center door is typically surmounted by a full-width, one-story shed roof. These dwellings first started appearing in the first quarter of the 19th century and are a persistent building form in the Upper Potuxent, seen into the early 20th century. Cornice returns on the gable ends are a characteristic Greek-Revival inspired detail.

The Two-Door House, a two-story dwelling with two center doors an the front façade and either three or four bays on the second floor. It may have either end chimneys or a single centered chimney. This is a German-inspired vernacular style, seen in greater concentration in Clagettsville and the Mullinix Mill area than anywhere else in the Caunty. Sometimes known as the Pennsylvania Farmhouse, it was brought by German settlers moving south to Frederick and Montgomery County.

The Center Cross-Gabled House, a two-story dwelling charocterized by a center gable or large dormer containing a Gothic Revival-inspired lancet or pointed orched window. This is the most common of all historic house types in the up-County and has several variants. It may be three or five bays wide, with or without a reor ell with sleeping porches, and with or without Queen Anne detoils such as patterned shingles, cut-away bays, and towers.



14/3 Etchison-Warfield House, 8200 Damascus Road (M-NCPPC, 1972)



15/13 Shipley-Mullinix House, 27001 Long Corner Road



15/73 Basil Warfield Tenant House, 8201 Damascus Road



15/29 Etchison Historic District, William and Pearl Moore House, three bays wide, 24221 Laytonsville Road





15/29 Etchison-Hawkins House, 7004 Damascus Road, five bays wide



15/5 Molesworth-Burdette House, 28600 Ridge Road, with two-story rear parch (now partially enclosed)



15/5 Molesworth-Burdette House, 28600 Ridge Road, front facade



15/17 Sarah Brandenburg House, 26301 Mullinix Mill Road, with rear ell, Queen Anne-Influenced shingles, gables, and bay windows

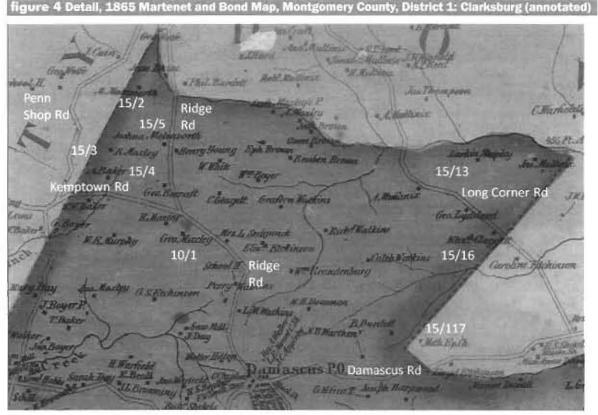


15/8 Clagettsville Historic District, Robert B. and Susan Moxley Hause, 28322 Kemptown Road, with Queen Anne-influenced tower and wood-shingled siding



15/71 Chrobot House (Margaret Price House), 24724 Hipsley Mill Road, with Germanic influence banked into a hillside with a two-story front parch and basement kitchen





Northern section of the Upper Patuxent with names and number of then existent roads and resources.

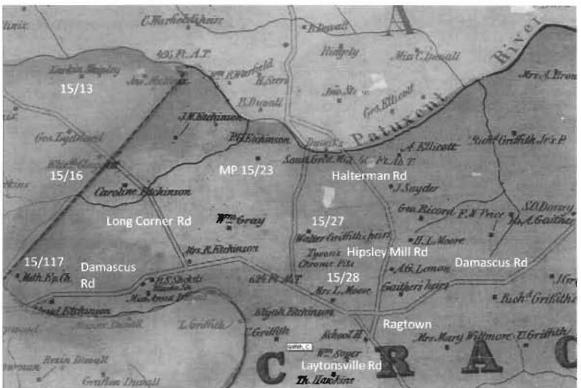


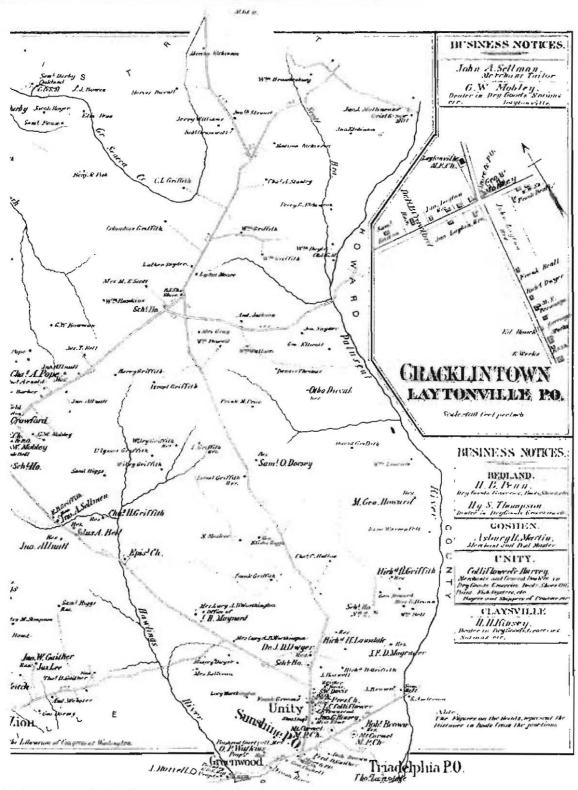
figure 5 Detail, 1865 Martenet and Bond Map, Montgomery County, District 2: Cracklin (annotated)

Southern section of the Upper Patuxent with names and number of then existent roads and resources.




Northern section of Upper Patuxent





Southern section of Upper Paluxent



Upper Patuxent and vicinity, including the communities of Clagettsville and Etchison (formerly Ragtown)

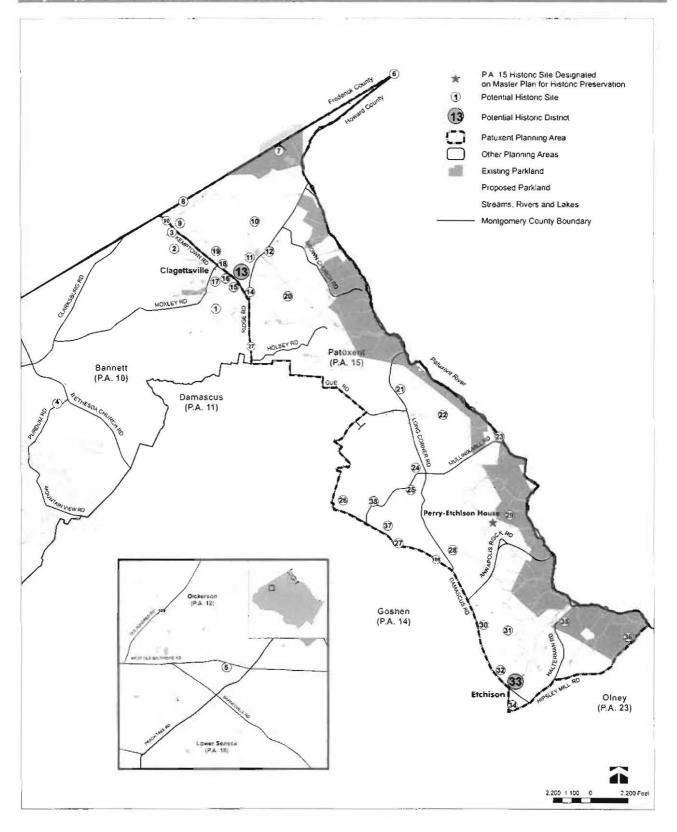


The Amendment





map 2 Upper Patuxent Area Historic Resources



Map #	Resource #	Historic Name	Street Address
1	10/1	Friendship	28110 Ridge Rd
2	10/3	John Moxley Farm	28800 Kemptown Rd
2 3 4 5 6 7	10/5	John D. Purdum House	28814 Kemptown Rd
4	10/18	Burdette-Riddle Farm	27100 Purdum Rd
5	12/10	James Lauman Farm	22000 Peach Tree Rd
6	15/1	Parr's Spring	4704 Old National Pike
7	15/2	Matthew Molesworth House	13501 Penns Shop Rd (moved to 13516 Golf Club Rd, Frederick County)
8	15/3	Rezin Moxley House	3597 Medd Ave
8 9	15/4	Alfred Baker House	28901 Kemptown Rd
10	15/5	Molesworth-Burdette Farm	28600 Ridge Rd
11	15/6	Becraft Farm	28500 Ridge Rd
12	15/7	Brown's Tobacco House	28601 Ridge Rd
13	15/8	Clagettsville Historic District	vicinity of Ridge Rd and Kemptown Rd
20	15/9	Capt. Clagett-Hilton Farm	28055 Ridge Rd
21	15/12	Thompson-Woodfield Farm	27211, 27217 Long Corner Rd
22	15/13	Shipley-Mullinix Farm	27001 Long Corner Rd (12-00937510), Long Corner Rd (12-00937510)
23	15/14	Mullinix Store Site	Mullinix Mill Rd (12-00935976)
24	15/16	Clagett-Brandenburg Farm and Tobacco House	26360 Mullinix Mill Rd
25	15/17	Sarah Brandenburg Farm	26301 Mullinix Mill Rd
26	15/19	Warthan-Day Farm	8711 Damascus Rd
27	15/20	Mt. Lebanon Methodist Protestant	8115 Damascus Rd
		Church and Cemetery	
28	15/21	John O. Etchison House	25611 Long Corner Rd
29	15/24	Wilson Warfield Farm	26725 Annapolis Rock Rd
30	15/26	Fred Watkins House	7373 Damascus Rd
31	15/27	Colonel Lyde Griffith/Merhle Warfield Farm	7305, 7307 Damascus Rd
32	15/28	Luther W. Moore Farm	7201 Damascus Rd
33	15/29	Etchison Historic District	vicinity of Damascus and Laytonsville Rds
35	15/30	Log Barn Site	24899 Halterman Rd (moved to 19816 River Rd, Poolesville, 17/54 Quarry Master's House)
36	15/71	Chrobot House (Margaret Price House)	24724 Hipsley Mill Rd
37	15/73	Basil Warfield Farm Damascus Rd (01- 00010395, 01-00010407)	8251, 8201, 8131
38	15/117	Mt. Lebanon School/Site of Mt. Lebanon Methodist Episcopal Church	26310 Mullinix Mill Rd

table 1 Sites and Districts Evaluated by the Planning Board



The Planning Board evaluated 31 resources located mainly in Planning Area 15 (Patuxent). The Planning Board:

- recommends that two districts be designated on the Master Plan for Historic Preservation and that staff and the County Council take up the issue of design guidelines for one of the districts. The Board removed 23 parcels from the Atlas that the Board excluded from the two districts that it recommends for designation
- recommends that 10 sites be designated on the Master Plan for Historic Preservation. Three of these
 sites were not yet on the Atlas, and the Board added them. The Board requests a recommendation from
 the County Council on whether to retain one of these sites on the Atlas if not designated in order to
 protect the site pending a contemplated future evaluation of all boundary stones along portions of the
 Frederick-Montgomery-Howard County borders
- recommends that 19 sites not be designated. The Board removed 18 of these from the Atlas. The Board
 retained the 19th consistent with its policy to keep sites on the Atlas pending County Council evaluation in cases where the Board and Historic Preservation Commission differ on whether to recommend
 designation.

The Planning Board noted that the Board or its staff would further update the Atlas as necessary following the County Council's evaluation of resources. The Board also identified additional resources for future evaluation as shown in the Context section of this Amendment.

Subsequent sections of this document give architectural and historical background for each resource as well as the Planning Board's specific recommendations for resources recommended for designation. These recommendations include applicable designation criteria; public interest determinations; environmental settings and included appurtenances; guidance on settings and appurtenances in case of property development or subdivision; historic district boundaries and included parcels; and categorization of parcels, buildings, structures, and features as contributing or noncontributing to the significance of the resource.



Historic Resources

Sites and Districts Recommended for Designation on the Master Plan



Resource #	Historic Name	Street Address
10/1	Friendship	28110 Ridge Rd
15/1	Parr's Spring*	4704 Old National Pike
15/5	Molesworth-Burdette Farm	28600 Ridge Rd
15/8	Clagettsville Historic District	Vicinity Kemptown and Ridge Rds
	(34 tax parcels)**	
15/13	Shipley-Mullinix Farm	27001 Long Corner Rd
		Long Corner Rd (non-contributing modern
		dwelling in same tax parcel, address unknown)
15/16	Clagett-Brandenburg Farm and	26360 Mullinix Mill Rd
	Tobacco House	
15/17	Sarah Brandenburg Farm	26301 Mullinix Mill Rd
15/20	Mt. Lebanon Methodist Protestant	8115 Damascus Rd
	Church and Cemetery	
15/29	Etchison Historic District (5 tax	Vicinity Damascus and Laytonsville Rds
	parcels)***	
15/71	Chrobot House (Margaret Price	24724 Hipsley Mill Rd
	House)****	
15/73	Basil Warfield Farm****	8251, 8201, 8131 Damascus Rd
		(01-0010395, 01-00010407)
15/117	Mt. Lebanon School/Site of	26310 Mullinix Mill Rd
	Mt. Lebanon Methodist Episcopal	
	Church****	

table 2 Sites and Districts Recommended for Designation on Master Plan

* If this resource is not designated, the Council should recommend whether to retain it on the Locational Atlas pending future evaluation of boundary markers along the Frederick-Montgomery-Howard County boundary

The Planning Board recommends that staff and the County Council take up the issue of design guidelines for Clagettsville. The Board also removed 10 parcels from the Allas excluded by the Board from its recommended 34-parcel Clagettsville Historic District. *The Planning Board removed an additional 13 parcels from the Allas not included within the Board's recommended boundaries for the five-parcel Etchison Historic District

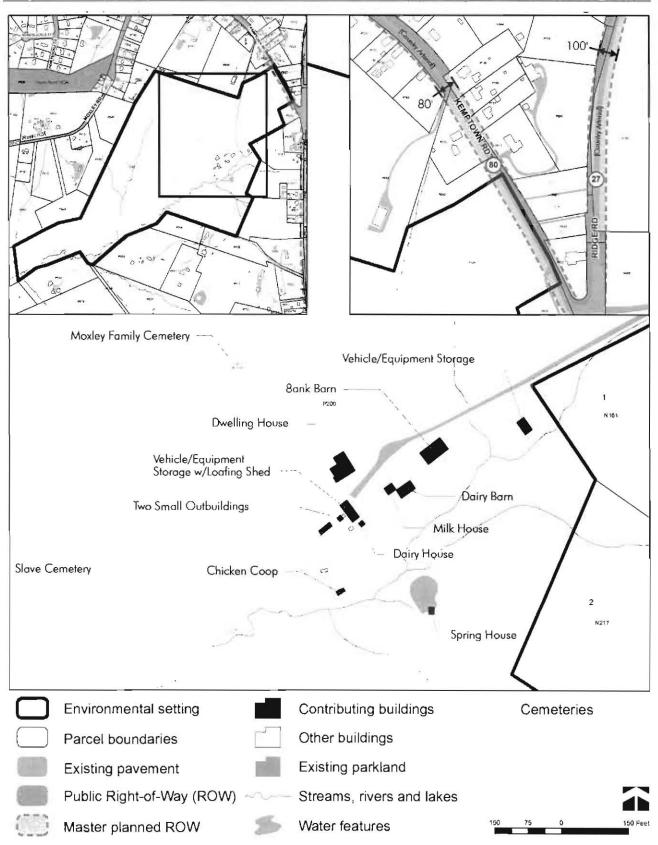
****The Planning Board added the site to the Locational Atlas.

For a summary of resources, tax identification numbers, and Planning Board actions, see Table 6.



map 3 Friendship (10/1)

28110 Ridge Road



Upper Patuxent Area Historic Resources planning board draft 44

D

10/1 Friendship, 28110 Ridge Road

Located on the southern boundary of Clagettsville, Friendship derives its name from one of the earliest and largest land patents in the area. William Moxley was married in 1785 and was already living on the farm when his father Nehemioh conveyed it to him in 1827. The farm is owned by a seventh-generation Moxley descendant.

The farm includes an outstanding array of buildings and structures that typify farming as it evolved in Montgomery County through the 19th and early 20th centuries.

Contributing buildings and structures include a dwelling hause, bank barn, gambrel-roofed dairy barn and milkhouse, spring house, two vehicle and storage buildings, one with attached loafing



shed, two chicken coops or poultry houses, a dairy house, and two domestic outbuildings of unknown purpose. The dwelling house, which is log covered by siding, has two front doors, a regional type derived from German building traditions from Pennsylvania that is no longer common in Montgomery County. The property also contains a family cemetery and a slave cemetery. Historically a 150-acre farm, the property now comprises 89 acres. Set in a valley, the farmstead is clustered in an area of about 4.7 acres, approximately 1,000 feet off the public road.

Zoning: RDT, RC

Criteria: 1a, 1d, 2a

Environmental Setting: The setting is the 89-acre parcel (P200). In the event of subdivision, the features to be preserved include vistas from Ridge Road and Kemptawn Road, contributing structures shown in the map, Moxley family and slave cemeteries, and the driveway approach from the northwest.

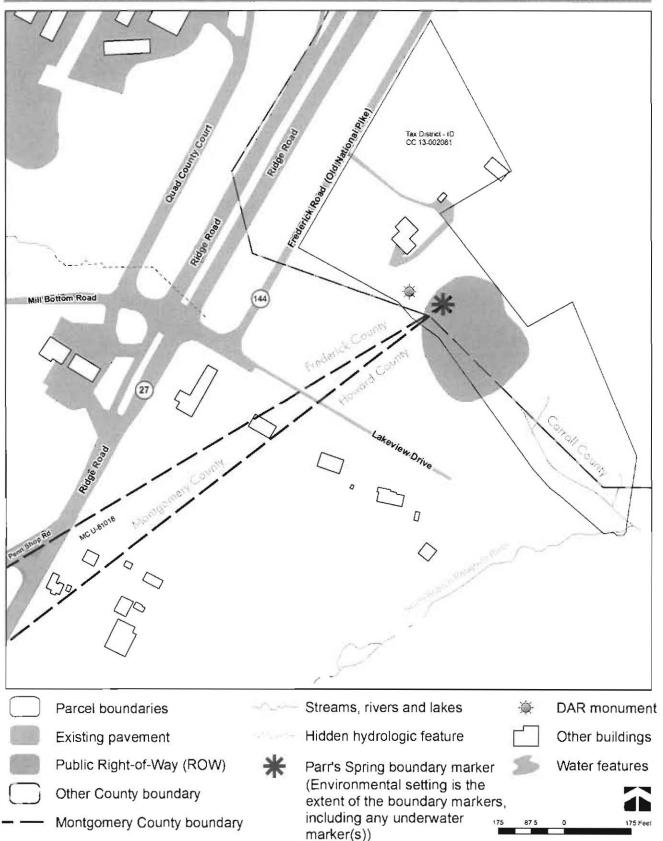


Bank Barn




map 4 Parr's Spring (15/1)

4704 Old National Pike



15/1 Parr's Spring, 4704 Old National Pike

Parr's Spring is a long-established and unique boundary point for Montgomery County, a commonly referenced landmark, and a notable naturol feature. The spring has been a county boundary morker since of least as early as 1727. Since 1776, this site hos been the only place in Moryland where four counties meet. The jurisdictions marked by Parr's Spring varied over time, os new counties were carved from old to meet the needs of new population centers for accessible county seats. By 1776, the spring joined Frederick, Montgomery, Baltimore, and Anne Arundel counties, and by 1851, Frederick, Montgomery, Carroll, and Howard counties. Parr's Spring appears on mony early maps, including the 1795 Griffith's Map of Moryland and, possibly, 1707 Fronz Ludwig Michel's mop of the Shenondooh Valley ond Upper Potomac River.



During the Civil War, the spring was a stop for the Army of the Patomac's Brigadier Generol Dovid M. Gregg's cavalry on June 29, 1863, on its way to Gettysburg.

Porr's Spring was named for John Porr, a Maryland resident and landowner from the 1700s who also lent his name to nearby Parr's Ridge, and Parrsville, near Mt. Airy. Many notable surveys have included Parr's Spring, including the 1834 Frederick-Montgomery County Boundary Survey and the 1980 Frederick-Montgomery-Howard County Resurvey, conducted by the Maryland Geological Survey at the request of the Maryland Assembly. In 1985, the Maryland Geological Survey dispelled a long-standing misconception that Parr's Spring formed the Potuxent River's headwaters when it officially identified a spring to the southwest as the river's source. Parr's Spring is actually the headwaters of the Potapsco River, which runs between Carroll and Howard Counties.

A modern concrete marker (c1954) protruding from a pond indicates the site of the spring and the junction of the four counties. The original boundary stone is under water next to the concrete marker, according to one of the property owners.

Zoning: Mantgomery County – RDT (Rural Density Transfer); Howard Caunty – RC (Rural Conservation); Frederick County – Agricultural; Carroll County – Conservation Criteria: 1a, 1d Environmental Setting: The setting is the extent of the boundary markers.

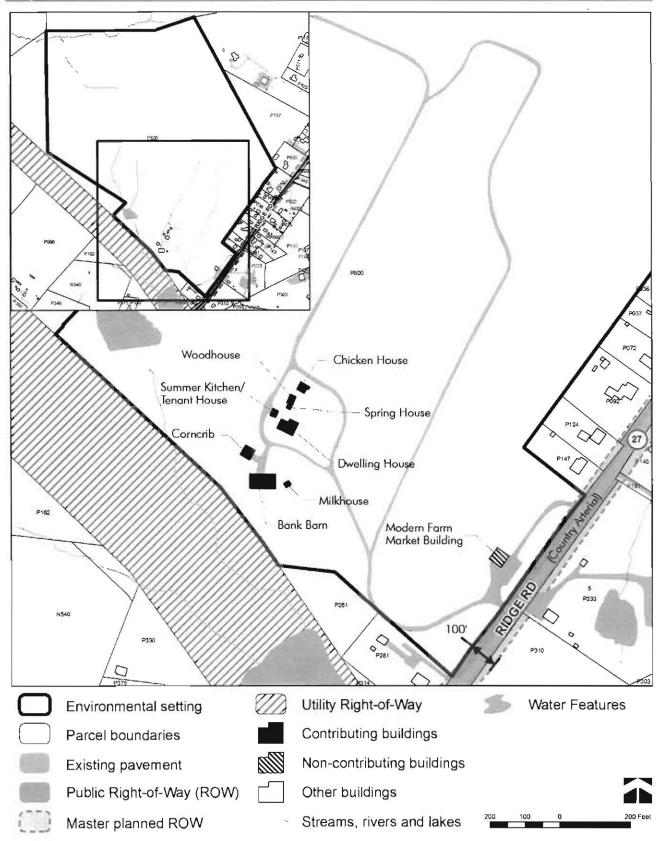
Note: The Planning Boord asks that if 15/1 is not designated now, the Council recommend whether to retain it on the Locational Atlas pending a possible future evaluation of boundary morkers along portions of the Frederick-Montgomery-Howard County boundary.



DAR Commemoralive Monument



Modern morker c1954 or earlier, next to original boundary stone



15/5 Molesworth-Burdette Farm, 28600 Ridge Road

The Molesworth-Burdette Farm is an outstanding farm complex notable for its well-maintained Victorian Vernoculor dwelling house of high orchitectural integrity and distinction, its diverse and well-maintained array of ogricultural outbuildings, and its prominent setting on a slape above Ridge Road. The resource has strong architectural significance and exemplifies the agricultural heritage of Upper Montgomery County in the late 19th and early 20th centuries. The farmstead represents two periods of ownership by two prominent families: the Molesworths, from 1854 to 1897; and the Burdettes, from 1897 to 1969. The only building that predates the Burdette ownership, the elegant stone spring house is believed to have been built by the Molesworth family.



Contributing buildings and structures on the property are the 1911 dwelling house, a summer kitchen/tenant house, a stone spring house that was once fed by a windmill, a woodhouse/equipment and storage building, a chicken coop with attached authouse and greenhouse, a closed forebay bank barn, a corn crib and granary with wagon shed and corn loft, a concrete-block milk house/well and pump house. The modern enclosed form market building is a non-contributing structure. The current owners, Richard A. and Noncy S. Biggs, have named the farm Rock Hill Orchard and run a pick-your-own operation that allows the public on this historic property. The Biggs have also placed an agricultural easement on the land to preserve open space.

Zoning: RDT

Criteria: 1a, 1d, 2a, 2d, 2e

Environmental Setting: The setting is parcel P800, being 137.85 acres. Features to preserve include contributing structures shown on the map and the driveway appraach from Ridge Road to the historic dwelling house. The property is not subject to subdivision due to an agricultural easement.

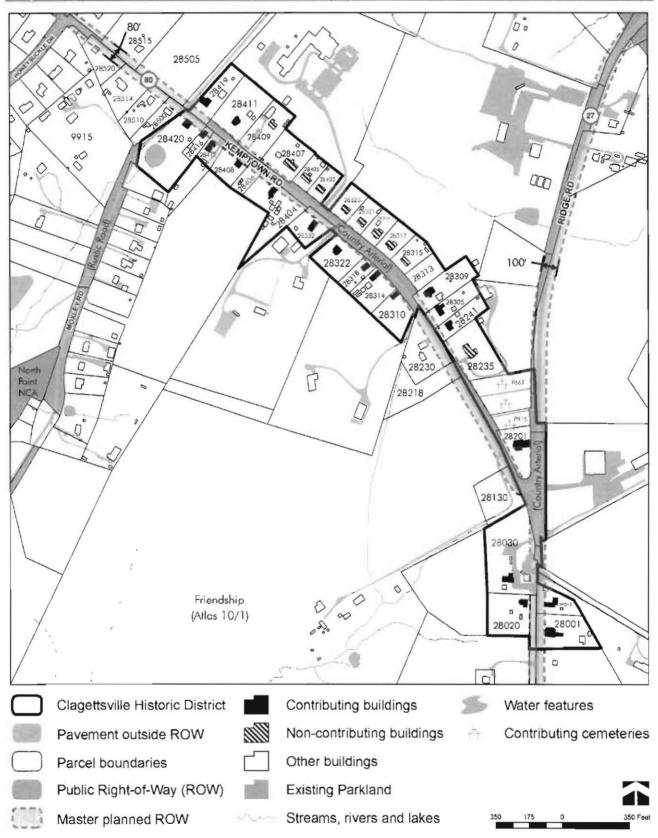


Summer Kitchen/Tenant House



map & Clagettsville Historic District (15/8)

PB Recommendation (34 Parcels)



15/8 Clagettsville Historic District

(In this section only, text in **bold** are properties within the Clagettsville Historic District)

The Planning Board recommends a 34-parcel district finding that Clagettsville has historical, cultural, and architectural significance. The resource is:

 highly representative of a rural kinship community, whose residents were united by family ties that formed the basis for sacial, religious, and economic life. The historical records document numerous business and social ties among residents, who, as extended family members isolated by geography and poor roads, played, proyed, and worked together. Existing visual cues of this kinship community are the small lots developed from the 1880s to the 1950 by family members; a cemetery whose



headstanes bear witness to generations of interwoven ties; and shared architectural traditions. These traditions include local styles of turned parch posts and concrete blocks as well as a concentration of frame vernacular dwellings, mainly two-door houses evidencing Germonic influence and Gothic Revival-influenced center-cross gable houses.

highly representative of the once prevalent rural 19th century settlement type—the linear crassroads
community. Existing visual cues of this pattern are the arientation of houses to the main street, the lack
of secondary streets, a crossroads anchored by a central institution of business (here a church), a backdrop of rural open space and form outbuildings, and the distribution of later commercial buildings (two
stores, now residences) along the road outside the care.

Clagettsville grew around the Montgomery Chopel Methodist Protestant Church, built at the junction of Kemptown and Ridge Roads in 1871. The community was probably named for or by John H. Clagett, whose crossroads residence, store, and blacksmith shop are prominently featured on the 1879 G. W. Hopkins Atlas, in a community called "Clagettsville." By 1885, Clagettsville had a one-room schoolhouse at the crossroads. By 1916, Clagettsville had a blacksmith, several stores, a two-room school house, a church, a separate church hall, and over twenty residences, most on one-acre parcels along Kemptown Road that had been deeded off farms by members of the Easton and Moxley families. By the late 1920s, the community included a garage, service station, and car dealership located at the crossroads. By the 1950s, additional properties on the east side of Kemptown Road had been created by deed and subdivision, maintaining the one-acre pattern of the earlier parcels. Land in the community came from **Friendship** (10/1), the **Becraft Farm (15/6)**, and the Boyer/Burdette farm. Residents included many members of the Easton, Clagett, Warfield, Becraft, Brown, Boyer, Burdette, Purdum, Baker, and Molesworth families, among others. Many of these families settled on area forms in the late 1700s and 1800s and still live in the Clagettsville vicinity today. A more detailed discussion of Clagettsville is found on subsequent pages.

Zoning: RDT, RC, C-1 (Clogettsville is the only crossroad community in the area not to have been given Rural Village Overlay zoning, which helps restrict uses and maintain and solidify village character. Designation could help preserve Clagettsville's rural crossroads character.) Criteria: 1a, 1d, 2a, 2d

Historic District Boundary: As shown on Map 6. Twenty-two porcels contain contributing buildings, structures, or features. The resources in the district date from 1871 to c1950. Buildings and structures built after 1950 are non-contributing and merit the lowest level of scrutiny for proposed changes.

Design Guidelines: The Planning Board recommends that staff and the County Council take up the issue of design guidelines for the district.



Clagettsville Historic Context

Kinship Community

Clagettsville is highly representative of a kinship community formed of family members who relied upon each other in an era of rural isolation. Kinship communities have been defined as settlements united by family ties that form that basis for social, religious, and economic life. Kinship is a structure of family connections by blood or marriage that was the primary influence in daily life.⁶⁷ From the late 19th century through the mid 20th century, Clagettsville residents were bound in a network of family relationships, with the Moxley and Easton families at the network's core. Siblings, cousins and in-laws lived, worked, worshipped and played in an interdependent way of life. Clagettsville grew organically with a large tract of land that was subdivided as descendants and other family members married and started their own households.

The core of the community was formed by descendants of Nehemiah Moxley, who owned extensive tracts of land in the area. Descendants of his three sons, William, Ezekiel, and Jacob, settled on his land and formed the community of Clagettsville. Giles Easton and Samuel Warfield acquired Friendship farm tracts in the 1880s, and their descendants joined Moxley descendants, settling on the land and remaining for generations.

In certain rural parts of the County, from the post-Civil War era through the early 20th century, both black and white residents were isolated from outside communities and depended on family for survival. In a study of black kinship communities, historian George McDaniel wrote of the close relationships among community members:

Although most households were nuclear families, the surrounding community was composed of relatives, making the community itself an extended family. Grandparents, aunts, uncles, and cous ins lived on adjacent lots or "just down the road." Not unusually, grandparents allowed their descendants to build houses on their land, thereby converting the homestead into an extended family. Thus, the elderly lived in close proximity to the younger generations in the community and passed on their ideas, values, skills, and ways of life to the young.⁶⁸

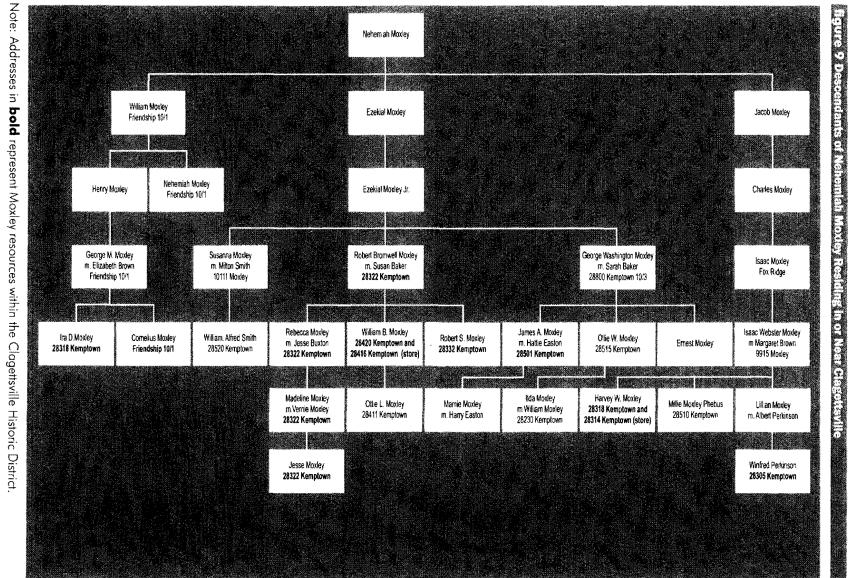
White kinship communities were different in that their residents did not experience the discrimination suffered by the black population in this era, yet they shared a commonality in the practice of extended family members banding together to make a living in an isolated rural environment. Following the 1896 death of George Moxley, owner of Friendship, generations of Moxleys and their extended family acquired lots and built houses and businesses along Ridge and Kemptown Roads in the Clagettsville vacinity. The Clagettsville area had limited interaction with outsiders, a condition exacerbated by Clagettsville's remote location and the poor condition of roads in the late 19th and early 20th centuries.

Economic Ties

Clagettsville residents were interdependent in their livelihoods and worked together on family farms and other businesses. Most residents listed farming as their primary occupation in census records from 1890 to the 1930s. Residents grew vegetables, kept chickens and a few hogs. Ben Easton, at 28408 Kemptown Road, operated a 16-acre general purpose farm on land his father assembled in 1877 and 1882. William B. Moxley of 28420 Kemptown Road described himself as a farmer and engaged a servant to help with house chores. Food processing was a collective activity taking place across property lines. Neighboring family members gathered for apple butter making and hog butchering, events which combined socializing with the work at hand.



⁶⁷ Carolyn Earle Billingsley. Communities of Kinship: Antebellum Families and the Settlement of the Cotton Frontier (University of Georgia Press, 2004). ⁶⁸ George McDaniel, Black Historical Resources in Upper Western Montgamery County, Maryland (Sugarloaf Regional Trails, 1979), p 23. Such kinship communities were initially established on land acquired by one or more freed blacks, often part of the plantation on which the residents had been enslaved. A number of black kinship communities have been formally recognized by designation of the public buildings, churches, and schools (see Places from the Past). One historic district is designated as a kinship community—the Hawkins Lane Historic District (35/54)—found to be historically significant as an early 20th century residential enclave. Hawkins Lane was a black kinship community for over half a century, inhabited largely by members of the Hawkins family, following the initial 1893 purchase by James H. Hawkins. Hawkins Lane was designated on the Master Plan for Historic Preservation in 1990.



Upper Patuxent Area Historic Resources phanning board draft

ដ្ឋ

5

While most Clagettsville residents were engaged in farming, others were merchants, building industry workers, and road improvement workers. Ottie (Tom) Moxley of 28411 Kemptown Road, involved in both farming and building, was a dealer of farm products and a lumber hauler. Jake Moxley, of 28332 Kemptown Road, son of Robert B. Moxley, bartered hay for a living. Residents engaged in the building industry aided in the construction within the community. Robert S. Moxley operated a sawmill, while George Easton, who lived with his brother at 28408 Kemptown Road, was a carpenter. In 1900, John Burdette, of 28404 Kemptown Road, was a well driller. Several Moxley family members worked at People's Lumber in Mt. Airy.

The poor quality of up-County roads contributed to the community's insular nature. While the B&O Railroad (1873) and streetcars (from 1890) were providing access and drawing outsiders to down-County areas, residents in remote areas of the County became more insular than ever. In the 20th century, road improvement projects became a source of employment for some Clagettsville residents. Generations of the Easton family were road laborers through much of the 20th century. In the 1930s, Raymond J. Easton was a road laborer, living with his parents, Ben and Laura Easton at **28408 Kemptown Road**. Harry W. Easton, Ben and Laura's grandson, grew up at **28404 Kemptown Road** and worked for R.H. Moxley's paving business (until his death in 1976). His son Harry (Gene) Easton worked for the Moxley Inc. paving business (late 1980s).⁶⁹

After the establishment of the State Roads Commission in 1908, road conditions began to improve. Between 1910 and 1915, over 1,000 miles of state roads were constructed statewide. As roads improved, truck farming developed. Farmers with small lots operated truck farms in the early 20th century, providing produce and goods to be sold at market. Improved roads connected Clagettsville, like other rural communities, to the outside world, and were ultimately a contributing factor, along with many other aspects of modern society, to the decline of rural ways of life.

After a hiatus during World War I, more roads were built or paved in the 1920s and 1930s. Clagett's blacksmith shop in the horse and buggy era gave way to Warfield's service station in the second decade of the 20th century. Hamilton Deetz Warfield acquired a plot of land on the west side of Ridge Road in 1919 and operated an automobile service station at 28030 Ridge Road, catering to local traffic.

People's Lumber Supply Company

An example of how economic ties bound the kinship community together, People's Lumber Supply Company, Mt Airy, was an employer for Clagettsville residents and a source of building material. In 1889, Harry B. Moxley, son of Robert B. Moxley, owned and operated a straw and lumber company known as the Moxley Straw Company. The business became known as Moxley Straw & Lumber Company in 1900, when Harry's nephew Ira D. Watkins joined the business. Ira's brother Raymond and father Thomas E. Watkins bought the company in 1907. In 1916, Ira Watkins bought the business with help from his father and operated under the name Thomas E. Watkins and Sons. In the early 1930s, the company was incorporated as Peoples Lumber and Supply Company, with Ira Watkins president.²⁰ Stock was sold to family and friends.

For much of the 20th century, Jesse Buxton was in charge of the concrete and cinder block department of People's Lumber and Supply Company. Jesse Alvin Buxton (1877-1962) was the brother-in-law of Harry B. Moxley, having married his sister Rebecca Moxley (1879-1964) in 1906. According to family historian, Allie May Moxley Buxton:

The cinder blocks were known for their outstanding quality. Also, the company featured decora tive concrete posts for which they had various molds. These decorative posts were very popular during the 1930s, being ordered by customers from many areas.⁷¹

In addition to porch posts, concrete blocks were in great demand for dairy barns built during this era.



⁶⁹ Buxton, p. 195.

⁷⁰ Buxton, pp. 157-9.

⁷¹ Buxton, p. 177.

⁷² Kingstead Farm MIHP form, Resource 11-10, Andrea Rebeck, 1987.

The dairy barn at Kingstead Farm (11/10) was built in 1932 with concrete blocks "purchased readymade in nearby Clagettsville."⁷² The company was re-incorporated in 1975 when Watkins sold controlling interest to R. Delaine Hobbs, a cousin, who continued to operate the business until it closed in 1997. The family opened an antiques business, Shops of Yesteryear, in the building.

Marriage Ties

The tradition of intermarriage in the Upper Patuxent area contributed to the close-knit character of Clagettsville. Marriages were often alliances between families. Three Moxley brothers each married Baker sisters and various members of those families populated the Clagettsville community. Another resident, Ollie Washington Moxley (28515 Kemptown Road) married Lelia Alvin Merson, while his brother Ernest married Lelia's sister-in-law Lillie Mae (Mae) Watkins and also settled in the area. At times these family relationships became complex, as family historian Allie May Moxley Buxton wrote,

Lelia was Mae's aunt as Lelia was sister to Mae's mother, Sallie Merson Watkins. Bertie Bellison Watkins was sister-in-law to Mae, and yet, Mae was also her aunt, by marriage, as Mae's husband, Ernie, was brother to Bertie's mother, Hattie Moxley Bellison.⁷³

Religious Traditions

The Methodist Church was a keystone of the Clagettsville community. The Moxley family was instrumental in establishing the Montgomery Chapel Methodist Protestant Church at 28201 Kemptown Road next to the family farm in 1871. The church was built at the prominent junction of the Quaker Road (Kemptown Road) and Buffalo Road (Ridge Road). Local resident George Easton built the updated Gothic Revival church, in 1904.

Spiritual and social life converged in the church, where anniversaries and weddings were held, and more recently, family reunions took place. The Moxleys were instrumental in the establishment of the Montgomery Chapel and later Montgomery UM Church and in its vitality. Floyd Simms Moxley of Friendship wrote a history of the church in 1971. His brothers Emory and Golden Moxley were church sextants. Alvie A. Moxley was credited for his role in making the annual Sunday School picnic and parade the largest in the area. Moxleys and Warfields constructed and furnished church buildings, taught Sunday school, played organ, sang in the choir, and were buried in the cemetery. A church hall was built in 1916 on part of Friendship facing Kemptown Road, opposite the Montgomery Chapel Methodist Protestant Church.

Kinship Community Settlement Patterns

A key indicator of a kinship community is the pattern of settlement, in which residents live in proximity. Giles W. Easton, father of Ben and George, established the pattern of one-acre residential lots facing Kemptown Road that came to characterize Clagettsville. He parceled off the first of such lots to Albert Baker in 1884, at the corner of Moxley Road, now 28420 Kemptown Road. Easton conveyed another one-acre lot to John Burdette, in 1893, on which 28404 Kemptown Road is located.

Starting in 1901, Moxley descendants began building houses of their own on one-acre lots facing Kemptown Road. These houses include 28318, 28322, and 28332 Kemptown Road, all built between 1901 and 1905. Later generations inherited these houses, while additional family members chose to build or acquire their own houses nearby, seeking to remain in the family settlement.

By the early 20th century, the community was large enough to have a sub-district, known as Dogtown. This area included houses built or owned by Easton descendants, living on land that had belonged to Giles Easton. These houses include 28408 and 28404 Kemptown Road. According to local tradition, Dogtown received its name from the hunting dogs kept by the Eastons, who were avid hunters. In this vicinity were stores frequented by Clagettsville residents, located at 28314 and 28416 Kemptown Road.

The one-acre pattern was continued through the 1950s by deed and subdivision.



⁷³ Buxton, p. 198.

Germanic Culture

Clagettsville's Two-Door Houses are representative of the Germanic influence found in this region of the County. The large wave of German settlers arriving in Frederick County throughout the 1700s and early 1800s brought Germanic cultural traditions to the area. As these German settlers moved through the northern region of the County, along the ridgelines and through the Monocacy Valley, they influenced the architecture and settlement patterns of the Upper Patuxent region. German settlers also brought the tradition of banked architecture. The bank barn, built into a hillside, provides access to both upper and lower levels and with a pronounced forebay or overhang, is one such distinctive building type. Other banked buildings include dual use outbuildings, and houses with front entries on two levels, such as the Chrobot House (Locational Atlas Resource 15/71).

By the post-bellum era, the local culture of up-County farm families was a melding of English and Germanic culture. Into the 1930s, area farms continued to grow tobacco, a crop established by English settlers. Residents chewed tobacco into the late 1800s. A Clagettsville resident recalled the provision of spittoons in the original Montgomery Chapel building (1871-1904) for the use of congregants during the sermon.⁷⁴

Germanic traditions that came to characterize the Upper Patuxent area included bank barns, German plan towns, and architectural traditions including log construction with corner notches, basement kitchens, banking structures into hillsides, and two-door houses.

Crossroad Origins and Linear Settlement

The area around Clagettsville was once only farmsteads. In 1871, the Montgomery Chapel Methodist Protestant Chapel was built at the crossroads of the Buffalo (Ridge) and Quaker (Kemptown) Roads as an offshoot of the recently disbanded Brown's Chapel on nearby Brown's Church Road. William C. Clagett was a farmer who began purchasing land in the vicinity in the 1850s. His dwelling is shown on the 1865 Martenet and Bond Map on farmland lying off the main road between the Patuxent River and the junction of Ridge and Kemptown Roads. In 1874, he purchased a small crossroads parcel that fronted on the east side of the Buffalo Road (28015 Ridge Road) (deed was recorded in 1876), perhaps to help establish his son John H. Clagett (b. 1854) as a roadside merchant. John was probably married by 1877, and per Census records had a new child by 1878. His choice of wife may have influenced his decision to take up commerce; Eugenia "Jennie" Etchison was the sister of Marcellus Etchison, a former school teacher who in 1876 purchased land from Lydia Etchison Moore of the Luther Moore Farm (15/28) to open a blacksmith shop and store at the junction of Damascus and Laytonsville Roads.

John and Jennie Clagett appear to have put Clagettsville on the map, literally. The G.M. Hopkins Atlas of Montgomery County Maryland, published in 1879 and reflecting conditions c1878, labels the crossroads as "Clagettsville," the first known instance that the name appears on a map, and prominently shows the "John H. Clagett store, blacksmith shop, and residence." John had good marketing instincts: he not only paid to list his name in the Hopkins Atlas but placed a business notice in it as well that read: "Clagettsville, Jno. H. Clagett, Dealer in Dry Goods, Groceries, Hats, Caps, Boots, Shoes, Chinaware, etc." This decision may have cemented the community's identity as Clagettsville.75

In 1879, John H. Clagett purchased an adjoining tract to the south of approximately 24 acres (28001 Ridge Road); the deed was recorded in 1882, perhaps after his business had become well established. John built an imposing five-bay side-gabled house with Greek Revival details. He eventually built other structures on his property. In 1899, the property was described as "improved by a good Store House and Large Dwelling, a blacksmith shop, carriage house, and stable and other outbuildings and orchard."⁷⁶ A current owner remembers that after her father purchased the property at 28001 Ridge Road, he tore down a large store in the 1930s.77



 ⁷⁴ Flavd S. Moxley, History of Montgomery Chapel, 1971.
 ⁷⁵ Note that John H. Clagett's brother-in-law, Marcellus, was neither a patron nor advertiser in the 1879 Hopkins Atlas, and interestingly, the Atlas merely shows a blacksmith shop and store at the Damascus/Laytonsville Road intersection, without displaying either Marcellus Etchison's name or calling the crossraads "Etchison," Marcellus eventually established a post affice in his stare, and thus that community, known previously as Raatawn, toak his name. Clagettsville never had a post office, but appears to have been called Clagettsville by dint of its store and blacksmith shap and a little help fram the Hopkins Atlas.

⁷⁶ Equity #1721, Judgment Record TD 2/420.

⁷⁷ Buxton, op. cit., page 4.

The fate of the buildings (blacksmith shop, store, and house) that seemed to have been on the original site (28015 Ridge Road) per the 1879 Hopkins Atlas is unclear. The current building on the site is a two-door side-gabled vernacular dwelling. It may have been a combination residence/store first occupied by John Clagett and then by tenants who helped operate John's business or by tenants who helped William Clagett farm, or it may have been built later, after John improved his larger property to the south. The 1880 Census lists an African American blacksmith and his family adjacent to the entry for John Clagett, and perhaps this blacksmith lived in the tenant house at 28015.

Land for a school was purchased 1884 from John W. Burdette, who had a farm immediately behind and to the east of the two Clagett properties at 28105 and 28001 Ridge Road. The school parcel was triangular, bordered Buffalo Road (Ridge Road), and was about half an acre. A one-room schoolhouse was built by 1885, further anchoring the crossroads as a community center. The schoolhouse was expanded to two rooms by 1923. Garages and gas stations were added to the crossroads in the next decade.

One study has indicated that these linear crossroad settlements or rural hamlets were, except for isolated farmsteads, the second most common settlement type found in America. They are associated with agricultural economies and often declined after roads were improved in the early 20th century.⁷⁸

Clagettsville is a fine example of this settlement type, maintaining its orientation of houses to the historic roads, a lack of secondary roads, a backdrop of rural open space and farm outbuildings, a crossroads still punctuated by an institution or business (here a historic church dating from 1904 and several newer businesses), and the distribution of later businesses outside the core along the historic roads (two stores, now residences). Road improvements made possible the closure of its 1934 schoolhouse, against residents' wishes, and children were bused to Damascus instead.

Architecture

At the gateway to the southern edge of the district are the historic Clagett Houses and the site of the first store. The church and cemetery mark the primary intersection of Ridge and Kemptown Roads. The proposed historic district contains 34 parcels or lots, 22 of which contain contributing primary buildings, structures, or features.


The district includes two religious buildings—a church with cemetery and a former parsonage. There are three historically commercial buildings: a two-story 1915 store, a one-story c1930 store, and a gas station. As evidence of the important role kinship played in the development of Clagettsville, the historical record establishes that many of the buildings in the historic district were built or operated by Moxleys and their extended family, and others were later inhabited by Moxleys (see Figure 9).

Architectural Traditions

The Clagettsville district includes houses that represent local traditions and those that represent the early modern era recognizing national architectural styles. Vernacular house types found in Clagettsville are two-door houses and Gothic Revival-influenced houses.

The house form most typical of this era is the Gothic Revivalinfluenced house with center cross gable front facade. Particularly distinctive in this group is 28322 Kemptown Road, which in addition to having a center cross gable roof, features a Queen Anne style tower and shingle siding details. This residence, like others of the era, was built with chimney flues for wood stoves rather than fireplaces. Houses are typically between two and two-and-one-half stories tall and three to four bays wide with front porches.

The main distinguishing feature of Gothic Revival vernacular houses is the center cross gable roof. Houses of this type are



28322 Kemptown Road

²⁸ Jeffrey Winstel, The Unincorporated Hamlet: A Vanishing Aspect of the Rural Landscape, excerpted from National Park Service, Cultural Resources Monagement Online, Volume 17, No. 01 at http://crm.cr.nps.gov/archive/17-1/17-1-9.pdf.



found on Kemptown Road at 28318, 28332, 28404, and 28515, and on Ridge Road at 27902/28020. Another identifiable Gothic feature is the double-hung lancet window, found in the center gables of 28020, 28318, 28515 Kemptown Road; and found additionally on side gables of the architecturally elaborate (for the region) house at 28322 Kemptown Road. The Montgomery Chapel Methodist Protestant Church, built by the local community in 1904, features lancet windows singly and in pairs. The lancet window was still in use in 1916 when the church hall was built.

Several houses in Clagettsville are Vernacular Side Gable houses with no rear ell, or only a one-story ell. Early examples date from the 1860s to 1900, are three or four bay, side gable structures. Later houses without significant rear ells include the earliest center cross gable houses (28404 and 28515 Kemptown, and 27902/28020 Ridge Road).

From 1900 to 1910, residents built houses with a distinctive form that became popular throughout northern Montgomery County—the Center-Cross Gable house with double decker rear porch. At least three Clagettsville houses have nearly identical footprints, with a side gable front block, rear ell, and two-story porch inside the ell. These houses are 28322, 28332, and 28418 Kemptown Road. The house at 28322 Kemptown Road has a Victorian elaboration on this popular vernacular form. Built by Robert B. and Susan Moxley, about 1903, the house has elaborate Queen Anne style detailing including corner tower, wraparound porch with pedimented entrances, and patterned wood shingles.

Two-Door Houses, common in southern Pennsylvania and Frederick County, represent the Germanic influence in this portion of the County. The Pennsylvania German Two-Door House, is theorized to be a blend of English symmetry and traditional German form and plan. Early examples of two-door houses include 28015 Ridge Road and 28420 Kemptown Road.⁷⁹

The early 20th century brought increased communication with the outside world, including improved roads and automobile transportation. As the community turned outward, residents built nationally popular architectural styles and building types, including Craftsman style bungalows and the American Four Square house, such as at Ottie and Tressie Moxley's House, 28411 Kemptown Road (1918).

Structures from between 1905 and 1940 include Craftsman style bungalows and Four Squares, Colonial Revivals, and Tudor Revival houses. The structures tend to be smaller than earlier houses, typically one and a half-story with smaller footprints. In this group are also three commercial buildings, each built adjacent to the proprietor's residence. Harvey Moxley's c1908-15 store at 28314 Kemptown Road is a two-story front gable structure that originally had a full width front porch. Willie B. Moxley's 1930 store at 28416 Kemptown Road is a one-story front gable building with an entry in the front gable façade facing the street. H. Deets Warfield's garage is at 28030 Ridge Road, built next to the house in which he grew up, 28020 Ridge Road. The meeting hall built by the Montgomery Chapel Methodist Protestant Church in 1916 also was a front gable structure which stood at 28130 Ridge Road is no longer standing.





⁷⁹ 28520 Kemptown Road may have been a two-door house.

Another indicator of the close relationships among residents is the similarity of architectural details found on Clagettsville houses. Jesse Moxley related that neighboring siblings and cousins helped Robert B. Moxley construct his house at 28322 Kemptown Road, using lumber dressed at the family saw mill. This practice would have contributed to the similarity in appearance of houses. An example of similarities is a local style of turned porch post found on 28322 and 28515 Kemptown Road. (The latter house retained these distinctive turned posts until about December 2010, when they were stolen after a demolition notice was posted in September 2010.)

28322 Kemptown Road, Robert B. and Susan Moxley House, c1900 Queen Anne, posts no longer extant

- 2 28515 Kemptown Road, Ollie an Lelia Moxley House, c1896 Gothic Revival/center cross gable, posts removed, house slated for demolition
- 3 28322 Kemptown Road, Robert B. and Susan Moxley House, replacement posts
- 4 28510 Kemptown Road, Millie Moxley and Fuller Phebus House, c1924-28 bungalow
- 5 28230 Kemptown Road, William and Ilda Moxley House, c1930 bungalow

Family businesses supplied material for house construction. Several Moxley houses feature Craftsman style porch posts with concrete block piers. The Robert B. and Susan Moxley House, **28322 Kemptown Road**, was updated with these Craftsman style piers. Jesse Buxton, son-in-law of Robert and Susan Moxley, was in charge of the concrete and cinder block department of People's Lumber Supply Company, in Mt. Airy. Similar porch posts are found at 18230, 28510, and 28800 Kemptown Road, all Moxley family houses.

Historic Periods

1

The resources date from four historic periods: 1871-84, 1885-1904, 1905-40, and 1941-1950. Structures built after 1950 are non-contributing and merit the lowest level of scrutiny for proposed changes. Designation will help preserve the resources if Kemptown Road is widened.

First Period 1871-1884 The houses in the period are side gable structures that have Federal and Greek influenced design details. An example is 28001 Ridge Road (Clagett House). A vernacular house type highly representative of Clagettsville is the double entry house. The earliest known example in the area is the Friendship farmhouse (Resource 10/1). Four double entry type houses have been identified, though only one, at 28318 Kemptown still retains both door openings. Other Clagettsville examples include William Clagett's house at 28015 Ridge Road (1874), and Albert Baker House (1884), 28420 Kemptown Road.

Second Period 1885-1904 The house form most typical of this era is the Gothic Revival influenced house with center cross gable front facade. There are six examples of this type, found at 28020 Ridge, and Kemptown Road houses 28318, 28322, 28332, 28404, and 28515. Particularly distinctive in this group is 28332 Kemptown Road, which in addition to having a center cross gable roof, features a Queen Anne style tower and shingle siding details. This residence, like others in this era, was built with chimney flues for wood stoves rather than fireplaces. Houses are typically 2 to 2 ½ stories tall and 3 to 4 bays wide with front porches.

Third Period 1905-1940 Structures from this period include Craftsman style bungalows and Four Squares, Colonial Revivals, and Tudor Revival houses. The structures tend to be smaller than earlier houses, typically 1½ story with smaller footprints. In this group are also three commercial buildings, each built adjacent to the proprietor's residence. Harvey Maxley's c1908-15 store is a two-story front gable structure that originally had a full width front porch. Willie B. Moxley's 1930 store at 28314 Kemptown Road is a one-story front gable building which had its entry in the front gable façade facing the street. The Montgomery Methodist church meeting hall (constructed in 1916; no longer extant) at 28130 Ridge Road also was a front gable structure.



table 3 Clagettsville Historic District (15/08) Classification of Primary Resources

Primary resources (buildings, structures, features) built within the period of significance (1871 to 1949) are contributing(C). Primary resources built ofter 1949 are non-contributing resources (NC). Vocant lots are not shown.

Address	Historic Name	Style/Type	Date	Category	100 m
28201 Kemptown Rd (parcel P922) and Ridge Rd (parcels P915 and P867)	Montgomery Chapel Methodist Protestant Church and Cemetery	Church and cemetery	Church 1904, 1941 Cemetery 1871- present	С	
28235 Kemptown Rd	Edmund Rhodes and Joyce Warfield-Rhodes House	Minimol Traditional	1961	NC	
28241 Kemptown Rd	Church Parsonage	Colonial Revival	1948	С	
28305 Kemptown Rd	Winfred Perkinson House	Tudor Revival	1935	С	
28309 Kemptown Rd	Harvey Moxley House	Craftsman Cottage	1931	С	
28310 Kemptown Rd	William and Agnes Hoines House	3-Bay Side Gable	1904	С	
28314 Kemptown Rd	Harvey W. Moxley Store	Commercial Vernacular, Two- Story Front Gable	1915	С	R
28315 Kemptown Rd	Darnes Acres	Ronch	1974	NC	
28317 Kemptown Rd	Darnes Acres Minima	l Traditional	1965	NC	

Address	Historic Nome	Style/Type	Date	Category	Carlo Direction of
28318 Kemptown Rd	Ira D. Moxley 1901-5 Harvey Moxley 1908-31 storekeeper's house	Double Entry/ Center Cross Gable/Gothic Revival	c1901-1915	С	
28319 Kemptown Rd	Darnes Acres	Minimal Traditional	1963	NC	
28321 Kemptown Rd	Dornes Acres	Minimal Traditional	1961	NC	
28322 Kemptown Rd	Robt and Susan Moxley House	Queen Anne	1903	С	
28323 Kemptown Rd	William Whitman House Darnes Acres	Minimal Traditional	1960	NC	
28332 Kemptown Rd	Robt (Jake) and Orida Moxley House	Center Cross Gable/Gothic Revival	c1900-1903	С	
28403 Kemptown Rd	Bowersox House Darnes Acres	Minimal Troditional	1959	NC	
28404 Kemptown Rd	John Burdette House	Double Entry/ Center Cross Gable/Gothic Revival	c1884-1899	С	金
28405 Kemptown Rd	Evelyn Humerick House Darnes Acres	Mınımal Traditional	1957	NC	C. mus
28406 Kemptown Rd	Dornes Acres	Outbuildings	modern	NC	

table 3 Clagettsville Historic District (15/08) Classification of Primary Resources, continued

Upper Patuxent Area Historic Resources planning board draft 61



Address	Historic Name	Style/Type	Date	Category	And the second second
28407 Kemptown Rd	Dornes Acres	Mınımal Traditional	1963	NC	
28408 Kemptown Rd	Lewis and Laura Easton House	Queen Anne	c1895-1900	С	
28409 Kemptown Rd		Contemporary	1978	NC	
28411 Kemplown Rd	Ottie and Tressie Moxley House	Colonial Revival Four Square	1918-1920	С	
28412 Kemptown Rd	Esworthy-Allnuti House	Cope Cod	1942	С	
28416 Kemptown Rd	William B. Moxley Store	Vernacular	c1930	С	
28419 Kemptown Rd	Kessler House	Vernacular	1941	С	
28420 Kemptown Rd	Albert Boker/ William and Minnie Moxley House	Double Entry	1884	С	
28001 Ridge Rd	John H. Clogett House	Greek Revival	1879	С	American State
28015 Ridge Rd	Wm Clogett House	Double Entry	c1874	С	

table 3 Clagettsville Historic District (15/08) Classification of Primary Resources, continued

Upper Patuxent Area Historic Resources planning board draft 62

60

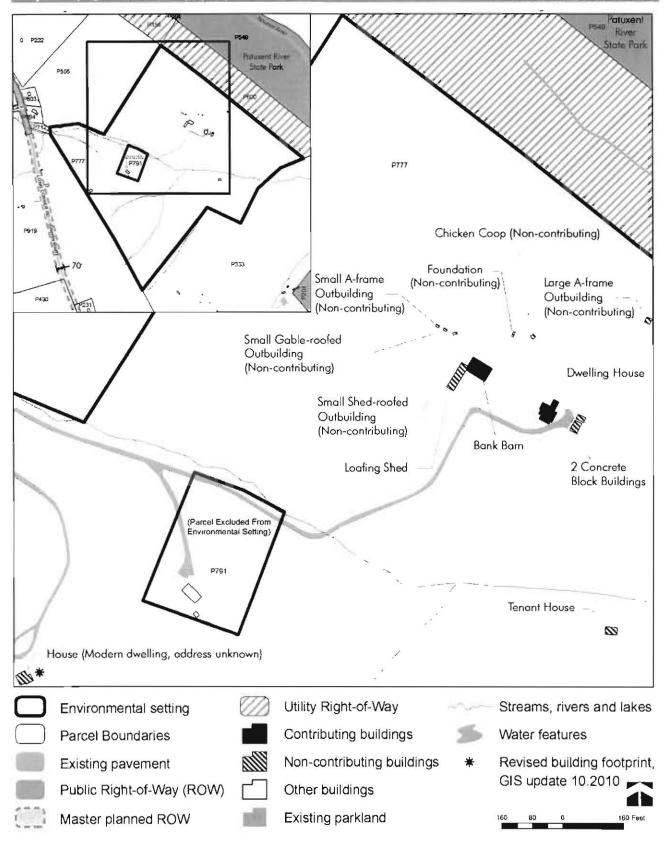
Address	Historic Name	Style/Type	Date	Category	1.5% The later of the
28020 Ridge Rd	Samuel D. Warfield House	Center Cross Gable/Gothic Revival	c1899	С	
28030 Ridge Rd	Warfield-Moxley Service Station	Commercial One-Story Front Gable	c1917-1930	с	

table 3 Clagettsville Historic District (15/08) Classification of Primary Resources, continued

Fourth Period 1941-1950 Structures built after World War II continued to have a historical connection with Clagettsville. Annie Easton and her husband John Esworthy built their house on Easton fomily property at 28412 Kemptown Road. This era saw the first use of brick in the community. The Montgomery Church congregation built a brick faced parsonage at 28241 Kemptown Road. The same year, the church received a face-lift when it was encosed in brick siding and the belfry was opened up.



map 7 Shipley-Mullinix Farm (15/13)





15/13 Shipley-Mullinix Farm, 27001 Long Corner Road/Unknown Address on Long Corner Road

The Shipley-Mullinix Form is significant historically and architecturally. Historically, the farm has had a lasting association with two of Maryland's longestablished families. The Shipleys owned the farm from 1834 to 1883 and are descended from Adam Shipley, who records show was in Anne Arundel by 1679. Members of the Mullinix family, who have owned the farm from 1883 to the present day, have resided here for six generations. The Mullinix family is descended from Jonathan Mullineaux, on Anne Arundel resident by 1705. The farm is historically and socially significant as well for its Mullinix owners' association with the Mullinix community that existed on the western end of Mullinix Mill Road in the late 19th century. This community included a store and



post office and several mills important to residents in the Upper Patuxent and Howard County. Montgomery County residents traveled through the farm to get to the mills and store.

Architecturally, the farm is significant for its fine array of buildings and structures that illustrate farm life from the mid 1800s to the 1920s. Contributing buildings include a three-bay farmhouse, attached ice house, and bonk born. Non-contributing buildings and structures include a two-door tenant house in extremely deteriorated condition, a loafing shed attached to the bank barn, two concrete block outbuildings, a building foundation northeast of the bank barn, a chicken coop, a large A-frame outbuilding, three small outbuildings (shed roofed, A-frame, and gable-roofed, respectively) northwest of the bonk barn, and a modern brick dwelling (street address unknown, within same parcel) locoted on the property's southwest boundary. The fine three-bay dwelling house sits an the crest of the hill overlooking an expanse of woods and fields. It was probably built by Larkin Shipley between 1851 and 1857, though possibly as late as 1900. The substantial bank barn dates from between 1860 to 1900. The attached ice house dates from between 1850 to 1930. A common folk building is the two-door tenant house, which was probably built oround 1910 or loter and is currently in ruinous condition. The two concrete-block outbuildings and the loafing shed attached to the bank barn date from the 1920s or later. An interior parcel, P791 (tax ID 12-02393851) is not included in the designation and contains a house built c1982. The Shipley-Mullinix Farm has an unusually secluded and undisturbed setting, illustrative of a culturol landscape highly representative of Upper Patuxent forms in the mid-1800s.

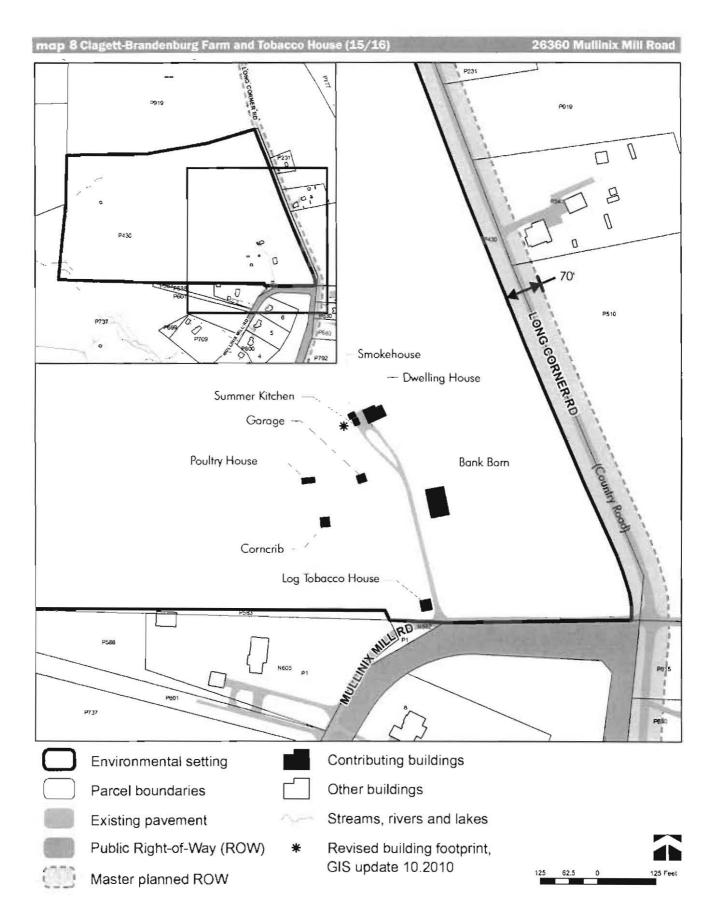
Zoning: RDT

Criteria: 1a, 1d, 2a, 2d, 2e

Setting: The setting is 90.3 acres (parcel P777). Features to be preserved include the contributing buildings shown on the map, the driveway approach from Long Corner Rood to the historic dwelling house, and the rolling open vistas looking south of the housing and barn. Excluded from the setting is interior parcel P791 (tax ID 12-02393851), which contains a c1982 house.









15/16 Clagett-Brandenburg Farm and Tobacco House 26360 Mullinix Mill Road

The Clagett-Brandenburg Farm is significant for its rore, intact log tobocco house, its intact agrorian landscape, its highly representative collection of ogricultural buildings showing farm life from the mid-19th century to the early 20th century, the remarkable integrity of its buildings and structures, ond an ownership pattern illustrative of the extensive kinship communities in the County's Agricultural Reserve.

William O. M. and Elizabeth Clagett are believed to have built the main block of the dwelling house after they purchased the 163.5-acre property in 1847. William and Elizabeth Clagett probably also built the log tobacco house. William Asbury Brandenburg was unmarried when he bought the 82.5-acre



property and moved into the old dwelling house. He likely built the new section of the house around 1913-1914 about the time of his marriage and birth of his first child. Brandenburg built the barn about 1917. His son, Jeremiah E. Brandenburg, rebuilt the smoke house about 1945, and built the garage from the timbers of an old barracks that stood near the bank barn. In this area of the County, tobacco was farmed well into the 20th century. The Brandenburg family has owned the farm since 1898. The dwelling house, tobacco house, summer kitchen, smokehouse, bank barn, corn crib, garage, and poultry house are contributing resources.

The log tobacco house is the best example of a standing tobacco house in the county. In the late eighteenth century, tobacco houses were the most camman outbuildings in the County. Today, no more than five or six tobacco houses remain, and they are found mainly in the northern reaches of the County, where tobacco was farmed well into the 20th century.

Zoning: RDT

Criteria: 1a, 1d, 2a, 2e

Environmental Setting: The setting is parcel P430, 82.38 acres. In the event of subdivision, the features to preserve include the contributing structures shown on the map, the driveway approach from Mullinix Mill Road, and frontage on Mullinix Mill Road and Long Corner Road that extends at a minimum the width and depth of the farmstead complex. The existing character of Long Corner Road, which is not a rustic road, contributes to the historic character of the resource.

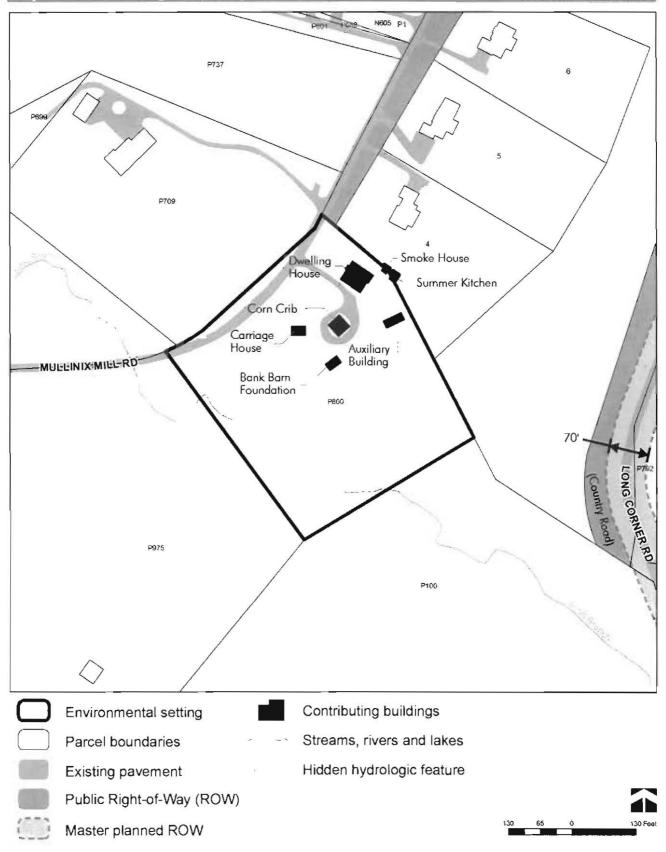


Dwelling House, southern façade, facing Mullinix Mill Road



map 9 Sarah Brandenburg Farm (15/17)

26301 Mullinix Mill Road



15/17 Sarah Brandenburg Farm 26301 Mullinix Mill Road

The Sarah Brondenburg Farm has architectural as well as historical and cultural significance. Architecturally, the property is significant both for its individual buildings and as a complex. The Queen Anne-influenced Victorian Vernacular dwelling house, built c1913-15, is one of only a few in the Upper Patuxent area. The farm olso contains an unusual asymmetrical combination corn crib and granary. Other contributing resources are a frontgabled carriage house, a smoke house, a summer kitchen, and a bank barn foundation. As a complex, the farm buildings illustrate numerous aspects of farm life in this part of the County from before the Civil War through the early 1900s-the orientation of pre-Civil War domestic buildings toward rivers and post-Civil War buildings toward newly constructed streets, the grain and tobacco-based



forming economy, and the use of outbuildings for domestic activities.

Historically, the farm represents longevity of ownership by two prominent families: the Etchisons (from c1819 to 1867) and the Mullinix/Brandenburgs (1867 to 1943). The assemblage of the farm property and its conveyances illustrate various aspects of the County's agricultural and social heritage—the highly proximate extended family settlement patterns in farming areas, the Maryland legislature's practice of requiring affected land owners to build state-authorized roads, the ever-present threat of farm debt and farm auctions, and the interruptions to doily life created by the Civil War.

Zoning: RDT

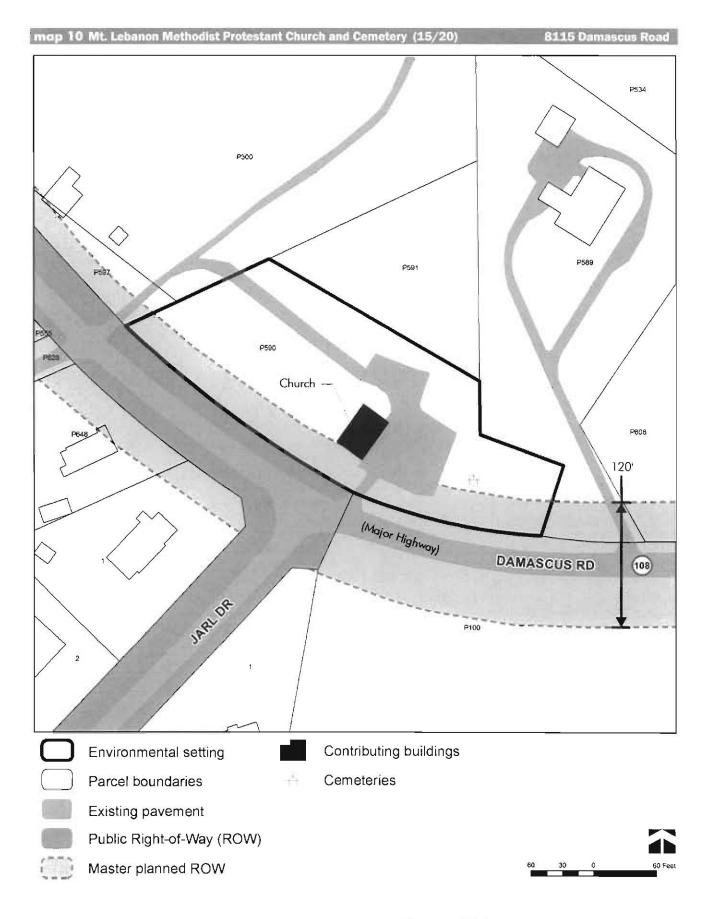
Criteria: 1a, 1d, 2a, 2d

Environmental Setting: The setting is parcel P800(five acres) plus any portion of the adjoining lot or parcel on which the smoke house and summer kitchen sit. The setting includes existing road right of way that exists by prescriptive easement within the parcel boundaries. The setting is not to be reduced.



Combination corn crib-granary (granary on left)





15/20 Mt. Lebanon Methodist Protestant Church and Cemetery, 8115 Damascus Road

The Mt. Lebanon Methodist Protestant Church, naw Mt. Lebanon Fellowship, is a fine example of a rural Victorian Vernacular church with a well-maintained and still used cemetery and an intact rural setting. Built in 1902, the church is a prime example of the simple front-gabled form favored for public buildings in rural Montgomery County in the 19th and early 20th centuries. The church and cemetery are owned by the Mt. Lebanon Church Association, which primarily is made up of descendants of the original lond provider, Jeremiah Lewis Williams. Williams and his descendants are buried in the cemetery, which also includes the graves of notable Montgomery County residents Downey M. Williams, a County Commissioner; Jerry Williams, a three-term County Councilor; Jerry Hyatt, a State Delegate; and



Herbert S. Hyatt, former President of the Bank of Damascus. The church also may be the last Methodist Protestant Church built in the Upper County, where the Methodist Protestant Church was predominant. Finally, the church is significant for its own links to the past. It was probably organized neorby on Mullinix Mill Road in the first Mt. Lebanon School, a former church dating from 1822 known as Benton's Church, after its founder and land provider, and then as Mt. Lebanon Methodist Episcopal Church, forerunner of the Damascus Upited Methodist Church.

Zoning: RDT

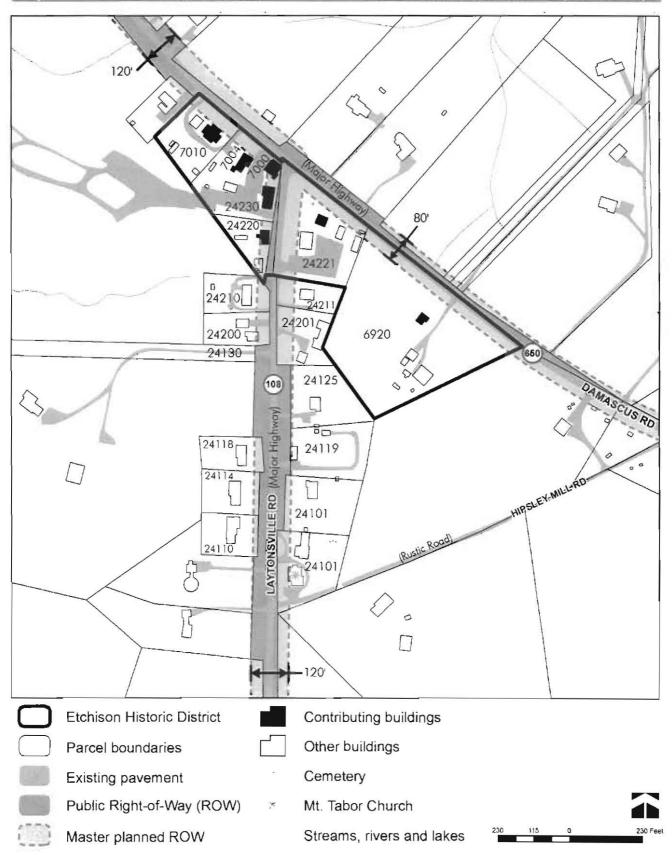
Criteria: 1a, 1c, 1d, 2a, 2e

Environmental Setting: The setting is the parcel P590, 47,715 square feet. This setting, which includes the church, cemetery, and master planned right-of-way, is not to be reduced. If Damascus Road is widened, design compromises may be necessary for protection of the resource.



map 11 Etchison Historic District (15/29)

HPC & PB Recommendation (5 Tax Parcels)



C

15/29 Etchison Historic District

The Etchison Historic District (15/29) is located in the town of Etchison, four miles south of Damoscus, three miles north of Laytonsville, and eleven miles east of Gaithersburg. Laytonsville Road (Rt. 108) forms the district's spine, bordered by Hipsley Mill Road at the south end and Damoscus Road (Rt. 650) at the north end. The five-parcel district contains seven primary structures dating mainly from the late-19th and early 20th centuries. Five of the primary structures are frame single-family houses (one with a log section) and two are purpose-built stores (see Table 4).

Etchison developed as a rural crossroads village in the immediate post-Civil War Reconstruction period. The Etchison community has its origins with the 1876 acquisition by Marcellus Etchison of land at the crossroods. A community identity, however, preceded Etchison, as the area had acquired the name of Ragtown sometime in the mid-1800s. Beginning in the 1880s, Etchison was populated largely with members of the Hawkins family, who were instrumental in operating commercial enterprises and active leaders in the Mt. Tabor Methodist Church (15/29-1). Members of the Moore family, ossociated with the Luther Moore Farm (15/28) also built houses in Etchison. Howkins family members continued to build houses in Etchison into the mid-20th century. The district displays an unusual dichotomy between residents who built outmoded residences long after their popularity waned on a regional scale, reflecting persistence of tradition, and up-to-date styles indicative of a consciousness of current trends in orchitectural design. The period of significance for the district is mid-1800s to 1948.

Zoning:

- Parcel P707 (7010 Domascus Road): R-200, RV (Rural Village Overlay Zone)
- Parcel P805 (7004 and 7000 Damascus Road, 24230 Laytonsville Road): C-1, R-200, RV
- Parcel P817 (24220 Laytonsville Road): C-1, R-200, RV
- Parcel P802 (24221 Laytonsville Road): C-1, R-200, RV
- Parcel P909 (6920 Damascus Road): R-200, RV

Criteria: 1a, 1d, 2a, 2d

Historic District Boundary: The historic district boundary is as shown on the map. All primary structures are contributing resources.



Nettie Hawkins Store (1915)



Etchison-Hawkins House (c1876-78)



table 4 Etchison Historic District (15/29) Classification of Primary Resources

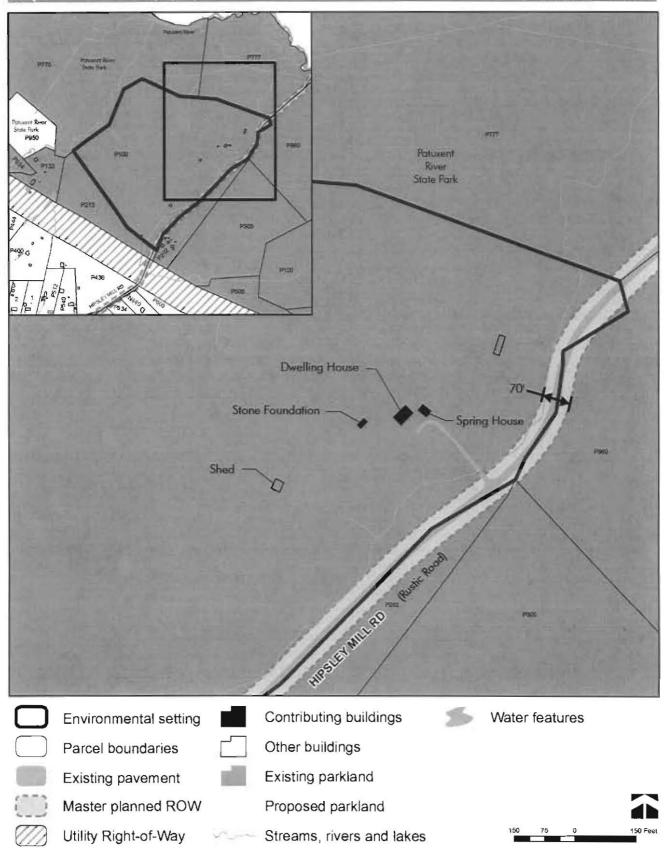
Primary resources (buildings, structures, features) built within the period of significance (mid-1800s to 1948) are contributing (C).

Address	Historic Name	Style/ Type	Date:	Category	- Alter - Harrison
6920 Damascus Rd	Walter and Ida Allnutt House	Vernacular Gothic Revival	c1912-17	С	
7000 Damascus Rd	Nettie Hawkins Store (Etchison Store)	Commercial Bungaloid	c1915	С	
7004 Damascus Rd	Etchison-Hawkins House	Victorian Vernaculor	c1876-80	С	
7010 Damascus Rd	Thomas F. Hawkins House	Colonial Revival Bungalow	c1917-18	C	
24220 Laytonsville Rd	Hipsley-Hawkins House	Vernacular	mid-1800s, c1912-23	С	
24221 Laytonsville Rd	William and Pearl Moore House	Vernacular Gothic Revival	c1916	С	
24230 Laytonsville Rd	Howkins Feed Store	Vernocular Moderne	c1922-23 c1947-48	С	

Upper Patuxent Area Historic Resources planning board draft 74

map 12 Chrobot House (15/71)

24724 Hipsley Mill Road



Upper Patuxent Area Historic Resources planning board draft 76

15/71 Chrobot House (Margaret Price House), 24724 Hipsley Mill Road (Added to the Locational Atlas by the Planning Board)

The Chrobot House is a frame residence banked into the hillside, with an exposed stone foundation on the front façade and two entry doors at the basement level. This distinctive construction is a Germanic tradition found extensively through Frederick County but relatively rare in Mantgomery County residences. Lowrence and Katie Chrobot, German immigrants, are believed to have built the house in 1903. The hause mixes stylistic features with its Greek Revival style half round gable window and front door with transam and sidelights, and Gothic Revival steeply pitched cross gable and full width parch. Located in the Patuxent River State Park, the Chrobot Hause is owned by the Maryland Department of Natural Resources and is inhabited and maintained through the State Curatorship program. The property includes

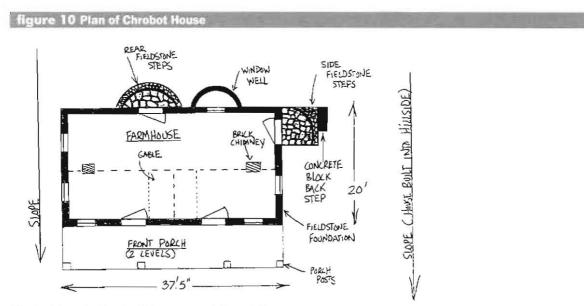


a domestic outbuilding, possibly a smokehouse or springhouse.

Zoning: RDT

Criteria: 1a, 1d, 2a

Environmental Setting: The setting is parcel P100, 59.4 acres, within the Patixent River State Park. The features to be preserved are the dwelling house, the spring house, the stone foundations, the tree line along the road, and the driveway approach from Hipsley Mill Road. Hipsley Mill Road is a Rustic Road. The inclusion of particles of the master planned right-of-way within the setting helps protect the resource and the road.

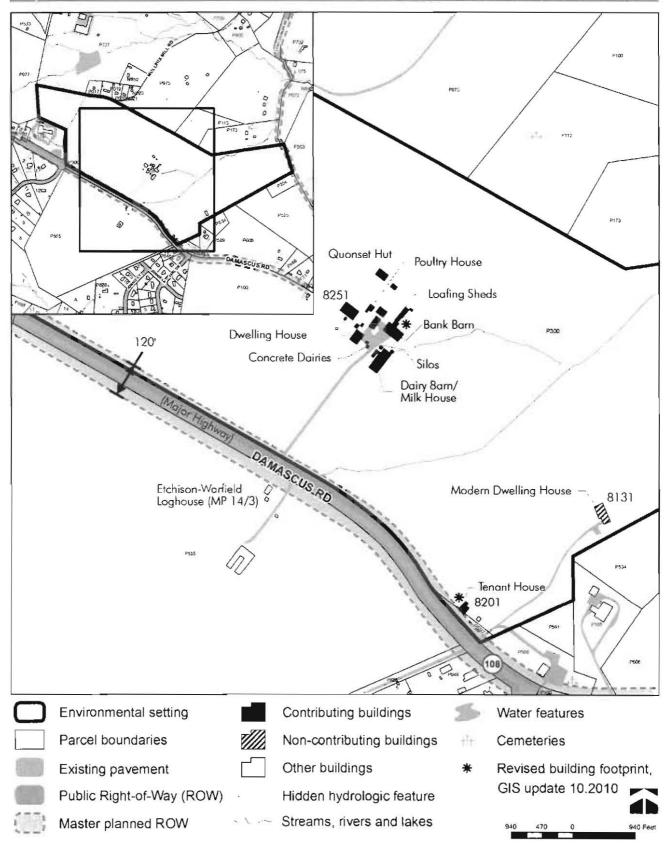


Charles Mazurak, Maryland Department of Natural Resources



map 13 Basil Warfield Farm (15/73)

8201, 8251, and 8131 Damascus Road



Upper Patuxent Area Historic Resources planning board draft 78

15/73 Basil Warfield Farm, 8201, 8251, and 8131 Damascus Road

(Added to the Locational Atlas by the Planning Board)

The Warfield Form includes an outstanding collection of residential and agricultural buildings that form one of the most complete formsteads in the region with a high level of integrity. Set on a knoll overlooking Domoscus Rood, the formstead commands o fine vantage point. Basil Worfield (1859-1931) established the farm with his wife Alice, née Mullinix, in 1893. The main dwelling house (8251 Domascus Road), sheltered in a grove of mature trees, is o fine example of a Gothic inspired center cross gable house with full width porch. A two-door tenant house (8201 Damascus Rood) is highly representative of a traditional Germonic building form found in the Upper Potuxent region. Prominently located east of the house is a gambrel roof dairy born and milk house, built by Raymond Warfield in 1930.



Contrasting concrete blocks embellish the structures. The dairy barn was expanded in 1951 with an addition of similar design. A large timberframe bank barn (1916) with vertical board siding features ornate sheet metal ventilators, and is augmented by a shed-roof corn crib. Two silos are significant features that are uncommon in the area—a terra cotta silo with dome roof and a concrete block silo. Farm buildings dating from the 1920s include two small concrete block buildings—a dairy building and a storage building—and an L-shaped poultry house with ottoched terra cotta block privy. A log barn located near the house was moved to a back field on the farm. All structures mentioned above are contributing resources. A modern dwelling house (8131 Damascus Rood) is a non-contributing resource.

Zoning: RDT

Criteria: 1a, 1d, 2a, 2e

Environmental Setting: The setting is 92 ocres, being porcels P300 and P597. In the event of subdivision, the features to be preserved include the farm complex and tenant house shown on the map, including all contributing structures, the historic driveway approach to the farmstead from Damascus Road, and vistas from Damascus Road. The house at 8131 Damascus Road is non-contributing. The environmental setting includes that portion of the Master Plan right-of-way that lies within the parcel.

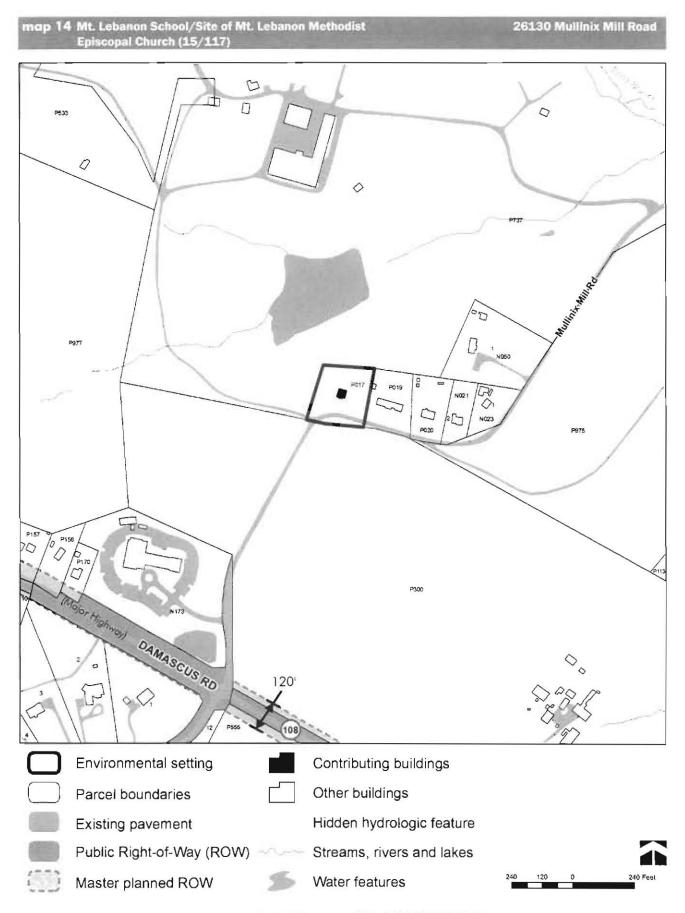


Dairy barn, silo, bank barn



Two-door tenant house





Upper Patuxent Area Historic Resources planning board draft 80

15/117 Mt. Lebanon School and Site of Mt. Lebanon Methodist Episcopal Church 26130 Mullinix Mill Road (Added to the Locational Atlas by the Planning Board)

The Mt. Lebanan School and the site of Mt. Lebanan Methodist Episcopal Church is architecturally, historically, and socially significant. The site was the center of cammunity life in the Upper Patuxent area fram 1822 to 1933. Both the site and the two buildings that have occupied it hold a large place in the memory and affections of local residents.

The property was the site of the first church in the Upper Patuxent---Benton's Church, founded 1822, later known as Mt. Lebanon Methodist Episcopol Church, and forerunner of today's Damoscus United Methodist Church, located elsewhere. The church was likely a log structure and was later covered with horizontal wood siding. Parishioners were instrumental



in getting government approval for one of the area's earliest public roads—the western portion of Mullinix Mill Road, leading from the church to Damascus Road. Union and Confederate soldiers are sold to have quartered in the church and watered their horses at nearby Scotts Branch, then known as Swan Harbor. Around 1872, the church was used as a school, known as the Mt. Lebanon School. This building was demolished in 1904. The structure had been used for manual training, surely some of the area's earliest vocational classes. It was also likely the site where a new congregation, the Mt. Lebanon Methodist Protestant Church, was organized prior to construction of a new building, at 8115 Damascus Road (15/20).


The Mt. Lebanon School was built c1901. The Mt. Lebanon School building still exhibits the front-gabled form favored for non-residential architecture through the 18th, 19th, and early 20th centuries in upper Montgomery County. Similar schools once in Clogettsville and Etchison are no longer standing. Many no-table figures taught at Mt. Lebanon School, new and old, including John T. Baker, the first teacher (1872), who became the first principal of Domascus High School and the namesake for John T. Baker Middle School. The school was converted to residential use by about 1936, after the School Board ordered the County's one-room schools to close. Once the school closed, J.H. Mullinix transported children for a fee along Mullinix Mill Road to Damascus Road to catch the regular school bus, using a horse-drown Dayton wagon, which was restored years later. This wagon is brought out for mony Damascus celebrations. The structure is the only remaining one-room school house in the Upper Potuxent area. It has been altered by vinyl siding, new windows, and additions.

Zoning: RDT

Criteria: 1a, 1d, 2o

Environmental Setting: The setting is the one-acre lot on which the building is located (P017). The setting is not subject to reduction.





Upper Patuxent Area Historic Resources planning board draft. 83

Resource #	Historic Name	Street Address
10/3	John Moxley Form*	28800 Kemptown Rood
10/5	John D. Purdum House*	28814 Kemptown Road
10/18	Burdette-Riddle Farm*	27100 Purdum Road
12/10	Jomes Lauman Form*	22000 Peach Tree Road
15/2	Matthew Molesworth House*	13501 Penns Shop Road
15/3	Rezin Moxley House*	3597 Medd Road
15/4	Alfred Baker House*	28901 Kemptown Road
15/6	Becraft Form*	28500 Ridge Road
15/7	Brown's Tobacco House*	28601 Ridge Road
15/9	Capt. Clagett-Hilton Form*	28055 Ridge Road
15/12	Thompson-Waodfield Farm*	27211, 27217 Long Corner Road
15/14	Mullinix Store Site*	Mullinix Mill Rd (12-00935976)
15/19	Warthan-Day Farm*	8711 Damascus Road
15/21	John O. Etchison House*	25611 Long Corner Road
15/24	Wilson Warfield Farm*	26725 Annapolis Rock Road
15/26	Fred Watkins Hause*	7373 Damascus Road
15/27	Colonel Lyde Griffith/Merhle Warfield Farm*	7305, 7307 Damascus Road
15/28	Luther W. Moore Farm**	7201 Damascus Road
15/30	Log Barn Site*	24899 Halterman Road

table 5 Sites Not Recommended for Designation on the Master Plan

*Removed by the Planning Board from the Locational Atlas.

**Retained by the Planning Board on the Atlas consistent with the Board's policy to keep resources on the Atlas pending Council evaluation in cases where the Planning Board and Historic Preservation Commission differ on whether to designate.

For a summary of resources, tax identification numbers, and Planning Board actions, see Table 6.

10/3 John Moxley Farm, 28800 Kemptown Road (Removed from Locotional Atlas by Planning Board)

The John Moxley Farm is a 70.9-acre form on the east side of Kemptown Road (Rt. 80), located within 1,500 feet of the boundary of Montgomery and Frederick Counties. The property, historically part of the large tract of land known as Friendship, is primarily open fields sloping gently down from the eastern corner toward the northwestern property line. The five-boy dwelling house is believed to have been built about 1877 when Jonathan (known as John) Moxley acquired the property from his father Ezekiel Moxley, son af Ezekiel Moxley Sr. and grandson of Nehemiah Moxley.

Alterations include replacement siding, tri-part picture windows flanking the front door, and a wrap-around porch dating from the early 20th century. In the early 20th century, the property



included a wormweed distillery. This part of Montgamery Caunty was one of the few areas anywhere known for growing and processing wormweed for health-related purposes. The wormweed mill was identified separately as a historic resource and has been previously evaluated and removed from the Atlas.

The farmstead includes the dwelling house, a smoke house, concrete block front-gabled garage, gableroofed concrete block dairy barn and attached milk house, a concrete block silo, a shed-roofed vehicle and equipment storage building. A log barn which stood when the property was originally surveyed in the 1970s does not appear to be still standing. The property included a family cemetery which was disturbed by farming operations. Loose tombstones are located on the eastern portion of the property.

Zoning: RDT

10/5 John D. Purdum House, 28814 Kemptown Road (Removed from the Locational Atlas by the Planning Board)

The John D. Purdum House, built in the mid-19th century, is a four bay, side gable structure with a rear ell. The house is covered with artificial siding and windows have been replaced. A wraparound parch has scrolled brackets and turned posts. The house may have once had two front doors, judging by the symmetrical arrangement of the upper bays and its similarity with the region's other two-door houses of this era.

In 1852, John Purdum married Sorah Ann Baker, daughter of Methodist Protestant minister Alfred Baker and his wife, Lauisa, daughter of Jacob Moxley and granddaughter of Nehemioh Moxley. The property was part of the holdings of Alfred Baker (15/4, 28811 Kemptown Road). It is believed that the couple,

with their six children, lived here until the death of Sarah Purdum in 1876 and that John D. Purdum remarried and continued living here. The John D. Purdum House is situated on the Fahrney Branch, which runs northwest of the dwelling house and crosses Kemptown Road. Zoning: RDT



10/18 Burdette-Riddle Farm, 27100 Purdum Road (Removed from the Locational Atlas by the Planning Board)

This resource is included at the request of the property owner. The Burdette-Riddle House was built in several sections. When first surveyed in 1974, the main section of the house was a three-bay side gable block with a lower north gable wing. A cement block rear addition was built by 1974. In more recent times, an attached garage was constructed on the northernmost gable end. This resource is said to have been the form of Benjamin and Mary Burdette. The house has been expanded over the years. One section is believed to have been built for James William and Cassandra Elizabeth Purdum Burdette. The farm included land on the opposite side of Purdum Road. A bank barn on that land was in dilapidated condition in 1973 and is no longer standing. The property was owned in the 1970s by Frances Riddle.



c1974

Zoning: RDT



2008 pictometry, view north

12/10 James Lauman Farm, 22000 Peach Tree Road (Removed from the Locational Atlas by the Planning Board)

The side-gable house on the James Lauman Farm has been extensively domoged by fire from a lightning strike in June 2007. A demolition permit opplication was filed March 2010 (Permit #532869). The windows were 6/6 sash but have mostly been removed or domaged. The structure is braced frame construction on a stone foundation and is covered by a standing seam metal roof and artificial siding dating from about the 1960s. In addition to the house, the resource includes a barrack barn, single crib log barn, a spring house, and a pump shed.



The house has a center passage plan with four-panel doors. A

one-level timberframe barrack barn is three bents wide. The center bent has a dirt floor while the outer two bents have raised wood floors. A grain raam with walls of beaded tongue and groove vertical boards is tucked in the corner of one of the outer bents. The roof is standing seam metal. An open shed with board and batten walls is attached to one gable end of the barrack barn. A single crib log barn has a dirt floor and partial loft. The façade of the east eaves has wide board siding, and a doar with a log sill. A shed roof overhang on this façade is held up by posts. The property is owned by Anne Laney, Jim Laney, and Judith Hazen Connery. Anne and Judith's parents purchased the farm in 1950.

Zoning: RDT

Upper Patuxent Area Historic Resources planning board draft 87



15/2 Matthew Molesworth House, Current Site: 13516 Golf Club Court, Frederick County, Original Site: 13501 Penns Shop Road, Montgomery County (Removed from the Locational Atlas by the Planning Board)

This resource was moved out of Montgomery County to Frederick County. The plan of the house complex is a modified H shape. The center of the H is a log section. On one end is a five-bay side gable, with ridge perpendicular to the log core. On the other end of the H is a two-story Victorian Vernacular



block with center cross gable frant façade and polygonal gable end boy. The structure includes a variety of other additions and extensions of more recent vintage.

Matthew Molesworth acquired the 104-acre property in 1866 from Benjamin and Ruth Todd. The farmstead was located on part of the tract known as Warfield and Snowden. Molesworth was already living on the property, according to the Martenet and Bond map. The resource also appears on the Hopkins 1878 map as the property of Matthew Molesworth. The Molesworth family owned the property until 1958. The property included a large barn and older farm buildings, which oppear to be no langer standing. In 1986, the property was conveyed to Frall Developers for over \$1 million. In 1989, the house was in dilapidated condition and the porch in disrepair. The Planning Board approved construction of a golf course in 1991. Plans called for converting the farmhouse into a clubhouse, or removing it. The house was moved about 1994 to 13516 Golf Club Court, Mt. Airy, Frederick County. In 1995, the 108-acre property was acquired by Montgomery County and it became part of the Rattlewood Golf Course.

Zoning: Original Site: RDT

15/3 Rezin Moxley House, 3597 Medd Avenue, Mt. Airy (Removed from the Locational Atlas by the Planning Board)

The resource incorrectly known as the Rezin Moxley House is a 6.04 acre property that straddles Montgomery and Frederick Counties. The property has a Mt. Airy mailing address and a Montgomery County tax identification number. It is accessed from Medd Avenue, in Frederick County. The Frederick County portion



contains a gambrel-roofed barn and a center cross gable dwelling that has been extensively expanded with side and rear additions. The Montgomery County portion contains a milk house and another gambrel-roofed barn, open fields that slope gently to the east, and a segment of the Fahreny Branch.

The property is the remainder of a larger form ance awned by Jacob Maxley, one of the sons of Nehemiah Maxley of Anne Arundel, who participated in the burning of the Peggy Stewart brigantine and its contraband tea in Annapolis in 1774. Nehemiah purchased land in upper northeastern Montgamery County for three of his sons, William, Ezekiel, and Jacob, and their descendants populate the Clagettsville area to this day. The 6.04-acre property is currently owned by a fifth-generation descendant of Jacob, Roger Buxton.

Jacob's farm was passed down to his son Risdon or Risden, and the "R. Maxley" house is shown in on the 1865 Martenet and Band Map of Montgomery County. The house is incorrectly shown on the G. Hopkins Map of 1879 of Montgomery County as "Rezin Maxley." The R. Maxley house was probably the log house that Jacab built around 1795 or 1800. Family historian, Allie May Maxley Buxtan, notes that Risden lived in this log house. She also notes that the log house was still in use in 1916, but that by 1940, the log house had become unusable and vacant. It is unlikely that the existing dwelling, clearly in Frederick County, is the R. Maxley house, which older maps show to be clearly in Montgomery County near the Fahrney Branch. The existing center cross gable dwelling was probably built in the late 19th or early 20th century by the Risden's doughter, Louisa, and her husband, Basil F. Buxton, or by their son, Basil Walter Buxton, who inherited the property in 1928. Basil Walter 8uxton may also have built the 1920's era gambrel-roof dairy borns. His son, Roscoe Buxton, brother of the current owner, was barn in the log house in 1916.

Zoning: RDT



15/4 Alfred Baker House, 28901 Kemptown Road (Removed from the Locational Atlas by the Planning Board)

This resource was the home and farm of Alfred Baker (1812-1885), an early Methodist Protestant minister and farmer in the area now known as Clagettsville. The Methodist Protestant Church was founded in Baltimore in1830 as an offshoot of the Methodist Episcopal Church, which was founded in 1784. Many events significant to the spread of Methodism in America occurred in Maryland, and Maryland became the stronghold of the Methodist Protestant Church. Alfred Baker was one of the original subscribers (financial contributors) of an early Methodist Protestant church—the Providence Methodist Protestant Church in Kemptown, Maryland, located just north of the Montgamery County border. Many upper Montgomery County families became subscribers of this church, a log meeting house built in



1836. By 1840, Alfred Baker had become a Methodist Protestant minister.

Alfred Baker morried first in 1832 to Louisa Moxley, daughter of Jacob Moxley ond granddaughter of Nehemigh Moxley. The earliest port of the house is believed to date from c1843-50. The property or o portion of it may have been conveyed to Alfred through Louisa's brothers, Reuben, Stephen, ond Risden Moxley. Until his death in 1885, Alfred Baker lived here, operating a farm os well as preaching the gospel. He outlived his only child (a daughter) and two wives, and was buried by a third. The house may have expanded with Alfred Baker's later marriages in 1872 and 1879 or after 1888, when an equity case was settled that resolved his estate. Baker held many appointments as a traveling minister or circuit rider and served in the Concord, Pennsylvania circuit as well as in the Baltimore, Patuxent, Frederick, Montgomery, Howard, and Jefferson circuits. He was one of three known ministers of Brown's Chapel, probably serving and preaching there during the divisive Civil War years. Brown's Chapel was the first church located in the Claaettsville area of Montgomery County and was the predecessor church of Montgomery Methodist Protestant Chapel and the current Montaomery United Methodist Church. Baker's life is illustrative of the early Methodist Protestant circuit riders, who traveled widely and left their wives to run the farms while they were gone. Alfred Baker's long tenure of service and preaching undoubtedly helped to both cement the foundations of the Methodist Protestant Church in Moryland and establish him as one of the major citizens in his upper Montgomery County community.

The resource includes a dairy with projecting front gable roof, a modern barn, a 1920s garage, and loafing shed.

Zoning: RDT



15/6 Becraft Farm, 28500 Ridge Road (Removed from the Lacational Atlas by the Planning Board)

When surveyed in 1973, the Becraft Farm included a two-story log dwelling house and a praminent bank barn. Neither of these structures is now standing. A recently constructed house stands on the foundations of the original. The walls of the bank barn foundation stand south of the house along the entrance drive. Still standing is a corn crib resting on stone piers, and a small front gable structure north of the bank barn foundation. The farm was owned by the Becraft family from 1855 to 1966.



Zoning: RDT





Log house, no longer standing

15/7 Brown's Tobacco House, 28601 Ridge Road (Removed from Locational Atlas by the Planning Board)

This resource was owned by Edward I. and P. B. Brown in the 20th century. The log tobacco house was still standing in recent years, but was dismantled by 2007. Tobacco houses of this type were built throughout the 19th century in Montgomery County, and possibly even into the early 20th century. Farmers in the Damascus area continued to grow tobacco well into the 20th century. Log tobacco houses were used almost exclusively in Montgomery for the curing of tobacco leaves. With stone chinking laid in a herringbone pattern and interior crosspoles, the tobacco house was typical of those found throughout the up-County area. The crosspoles were used for curing the tobacco leaves.



Historic maps indicate Henry Young living in this vicinity by 1865, and continued to live here in 1878. Still extant is o small frame gable roof structure that may have been an ice house. The structure is ventilated by a frame louvered cupola with delicate, Greek Revival-style detailing.

Zoning: RDT



Michael Dwyer, 1973



15/9 Captain Clagett-Hilton Farm, 28055 Ridge Road (Removed from the Locational Atlas by the Planning Board)

William Clagett ocquired this property in 1860 from the Moxley family of Friendship (10/1). Clagett built a store and house at 28001 Ridge Road c1874, donated land for a school near the lot at 28041 Ridge Road in 1884, and it is for him that Clagettsville was named. His house, a center cross gable structure with patterned shingles and diamond-shaped window was once representative of area houses dating from the late 1800s. The farmstead's integrity has been severely compromised by alterations to the historic house and other historic structures. The historic house has been expanded with several incompatible additions, and altered with replacement windows and modification of the front cornice. The complex includes a bank barn and dairy barn. Numerous modern buildings, including



mobile homes, metal sheds, and contemporary dwellings have been constructed in and around the farmstead.

Zoning: RDT

15/12 Thompson-Woodfield Farm, 27211 and 27217 Long Corner Road (Removed from the Locational Atlas by the Planning Board)

The Thompson-Woodfield Farm included a bank barn and center cross gable house when it was surveyed in 1973. The house has been disfigured with the loss of the center gable and removal of the front porch. Other alterations include replacement windows and artificial siding. The bank barn is no longer standing.

The farm was apparently owned by James Thompson by 1878 who had a residence located further east, closer to the Patuxent River, according to the Hopkins map. The existing dwelling, built closer to Long Corner Road, has a building form and style more typical of the c1900 era. Albert W. and Virginia D. Woodfield acquired the property in 1951 from Stinson and Annie Hilton. Albert W. Woodfield, Jr., et al have owned the property since 2000.



Zoning: RDT



Michael Dwyer, 1974



15/14 Mullinix Store Site, Mullinix Mill Road, near the Patuxent River (Tax Account Number 12-00935976) (Removed from the Locational Atlas by the Planning Board)

The Mullinix Store building was destroyed by fire in 2000. The two-story structure had a front gable entrance, shed roof parch, and shed roof side addition. Used for a store and past office around 1900, the Mullinix Store was a center of activity for local residents. Nearby were cider, sow, and grist mills, built by 1878, and all aperated by members of the Mullinix family. The store closed in the early 1930s. The site, located near the Patuxent River, is owned by the State of Maryland's Department of Natural Resources.

Zoning: RDT

15/19 Warthan-Day Farm, 8711 Damascus Road (Removed from the Locational Atlas by the Planning Board)

The farm was originally owned by Nathan Warthan. Under the Day ownership, in the 20th century, the farm was a dairy operation featuring prize-winning cows. The property includes a bank barn, milk house, terra cotto sila (missing its roof), and concrete stave silo. The dwelling house had a lag section that was torn off in the early 1900s when a frame addition was built. The house has had many alterations over the years.

Zoning: RDT



Bank barn, silos



Michael Dwyer, 1973





15/21 John O. Etchison House (formerly Madison Etchison House), 25611 Long Corner Road (Removed from the Locational Atlas by the Planning Board)

The John O. Etchison House is a five-bay frame farmhouse, likely built about 1882. John Osborne Etchison established a farm after acquiring 74 acres of land from his fother, Madison Etchison, and others. The house has been altered with ortificial siding, replacement windows, and rear and side additions ond enclosures. The farm is in the vicinity of the Bootjack community, named for the distinctive shape of the road intersection.



15/24 Wilson Warfield Farm, 26725 Annapolis Rock Road (Removed from the Locational Atlas by the Planning Board)

This resource is within Patuxent River State Park and includes two sites. Wilson Warfield Site 1 is a complex of buildings about 1.5 miles from Annapolis Rock Road along a private drive. A large barrack barn hos vertical board siding and standing seam metal roof. Other structures include a garage or equipment building and several poultry houses or sheds. Standing near the house site is a springhouse or dairy with projecting front gable roof.

Wilson Warfield Site 2 is more remote and is located approximately one-half mile closer to the Patuxent River. This site consists of an abandoned two-door house in deteriorated condition. A smaller structure, likely a summer kitchen, is located nearby.



Springhouse/dairy, Site 1

Zoning: RDT



Barrack barn, Site 1



Front lacade of two-door house with collapsed front porch, Site 2



Summer kitchen, Site 2



15/26 Fred Watkins House, 7373 Damascus Road (Removed from the Locational Atlas by the Planning Board)

When first surveyed in the early 1970s, this resource included a dwelling house and a bank barn. The bank born is no longer standing. The residence has been renovated and has replacement windows and a large rear addition. The five-bay structure has center cross gable roof and full width porch and likely dates from about 1900. The house has a box cornice with goble returns. The windows were 2/2 with narrow shutters. Windows are graduated with those on the first level taller than those on the second level. The house was covered with clapboard siding rather than the more commonly found German or lap siding. The property belonged to Fred Watkins in the early 1970s.



Zoning: RDT

15/27 Colonel Lyde Griffith/Merhle Warfield Farm, 7305 and 7307 Damascus Road

(Removed from the Locational Atlas by the Planning Board)

The Colonel Lyde Griffith Farm is associated with an influential citizen and early settler of the Etchison area. Colonel Lyde Griffith (1774-1832) was a County Commissioner, served in the 44th Regiment (Montgomery County) in the War of 1812, and was the grandson of patriot Henry Griffith. Col. Griffith also potented the 1,196 acre tract known as Griffithsburg, from which this farm comes. The farm is the site of the Griffith family cemetery, including the grave of Col. Lyde Griffith (headstones no longer visible). Chrome mines were operated on or near the farm from c1837 to at least 1865. These mines were associated with the leading American chrome mining and processing



entrepreneur, Isaac Tyson Jr., who operated the Tysons Chrome mines on or near the resource by the 1860s. Tyson helped create the American chrome industry by establishing numerous mines in Maryland and Pennsylvania and opening America's first chrome processing plant (in Baltimore).

The farm also contains a three-bay, log and frame dwelling house (now covered with vinyl siding), representative of 19th century vernacular architecture in Montgomery County. The date of the farmhouse is uncertain. However, it may date to the period between 1797, Griffith's first marriage to Anne Poole Darsey, and 1809, when he married his second wife, Amelia Wayman. The substantial dairy barn on the property is representative of 20th century dairy farming practices and construction techniques. Merhle Warfield constructed the concrete block dairy barn in 1930, with additions in 1937 and 1957. The farm is one of the last five operating dairy farms in the county.

Zoning: RDT



Dairybarn and sila



15/28 Luther Moore Farm, 7201 Damascus Road

(Retained by the Planning Board on the Atlas consistent with the Board's policy to keep resources on the Atlas pending Council evaluation in cases where the Planning Board and Historic Preservation Commission differ on whether to designate)

The Planning Board recommends against designation of this resource. The Luther Moore Farm consists of a 19th century vernacular dwelling house and a stable and equipment shed of modern construction. When first evaluated and recommended for designation by the Historic Preservation Commission and staff, the form also included two structures that stood behind the dwelling: a 19th century frome domestic outbuilding (summer kitchen or dairy house) and a rare log tobacco house that had been altered by the addition of a chimney and concrete floor and removal of the cross poles.



The owner subsequently noted that she removed the two structures in October 2010 for safety reasons because they had been damaged by storms that summer. The dwelling house, with an original section (the southeast block) dating from around 1847 and the main section dating from between 1912 and 1918, is representative of vernacular architecture in the Upper Patuxent from the mid 1800s to early 1900s. Its original section may be one of the oldest dwellings in the Upper Patuxent, and its first floor interior includes extremely wide floorboards, a box staircase, and large exposed overhead beams. Its early 20th century section typifies the five-boy side-gabled dwelling that became popular in the late 1880s in the Upper Patuxent. Nevertheless, the dwelling house has insufficient integrity to warrant designation of the farm without its to-bacco barn and domestic outbuilding. The dwelling was moved back several hundred feet from its original location along the read and has vinyl siding, replacement windows, replacement doors, a shed roof addition along the rear focade, and a two-car basement garage underneath the southern portion of the house. The mud and stone chimney was replaced by a brick chimney.

The property originally wos a 108-acre tobacco farm. Henry Moore first acquired the land from Frederick Gaither in 1842, part of trocts known as Resurvey on Hortley's Lot and Griffithsburg. His son, Luther W. Moore is believed to have built the original section of the house; Henry's grandson, Luther J. Moore built the later main section.

Zoning: RDT



Tobacco house, demolished October 2010



Domestic outbuilding, demolished October 2010



Luther Moore Farm, view from Damascus Road, 1970. The double crib barn (foreground) and log tobacco house (background) are no longer standing. Source. Steven Hawkins



15/30 Log Barn Site, 24899 Halterman Road, moved to 19816 River Road, Poolesville (Removed from the Locational Atlas by the Planning Boord)

This log barn (perhaps a tobacco house was moved (by 1997) from its original site on Halterman Road. It now serves as an addition to the Quarry Master's House (17/54), Seneca Creek State Park. The curator dismantled the structure and reconstructed it in its current location. The barn had lost its roof. In its new location, the resource was fitted with a new raof that protects it from the elements.

Zoning: Original Site: RDT Current Site: RDT



Barn moved to Quarry Master's House, 19816 River Road



Upper Patuxent Area Historic Resources planning board draft 96



table 6 Summary of Resources, Tax Account Numbers, and Planning Board Actions

The Planning Board's actions on the Master Plan of Historic Places are advisory only. Their actions on the Locational Atlas are final. Dates of action were November 4, December 13, and February 10 of 2010.

Sites

Resource No.	Resource Name	Address	Tax Account Number	Planning Board Actions
10/01	Friendship	28110 Ridge Road	12-00937190	Designate
10/03	John Moxley Farm	28800 Kemptown Road	12-0093792	Do not designate
				Removed from Locational
		······································		Atias
10/05	John D. Purdum House	28814 Kemptown Road	12-00937508	Do not designate
				Removed from Locational
				Atlas
10/18	Burdette-Riddle Farm	27100 Purdum Road	12-00939837	Do not designate
				Removed from Locational
				Atlas
12/10	James Lauman Farm	22000 Peach Tree Rd	12-00916302	Do not designate
				Removed from Locational
				Atlas
15/01	Parr's Spring	4704 Old National Pike	13-002061/U-81018	Designate
15/02	Matthew Molesworth	13501 Penns Shop Rd	12-00938638	Do not designate
	House	(moved to 13516 Golf	09-295097	Removed from Locational
		Club Court, Frederick		Atlas
		County)		
15/03	Rezin Moxley House	3597 Medd Ave	12-00925795	Do not designate
				Removed from Locational
				Atlas
15/04	Alfred Baker House	28901 Kemptown Rd	12-00923364	Do not designate
				Removed from Locational
				Atlas
15/05	Molesworth-Burdette Farm	28600 Ridge Rd	12-00923967	Designate
15/06	Becraft Farm	28500 Ridge Rd	12-01613937	Do not designate
				Removed from Locational
				Atlas
15/07	Brown's Tobacco House	28601 Ridge Rd	12-00923717	Do not designate
				Removed from Locational
				Atlas
15/08-1	Montgomery Chapel	28201 Kemptown Rd	12-01876507 (P922)	Not evaluated as a site
(map 2, #14)	Methodist Protestant	Ridge Rd	12-00936685 (P915)	Recommended for inclusion
	Church and Cemetery ¹	Ridge Rd	12-00936982 (P867)	in Clagettsville Historic
				District)
15/08-2	Ira Moxley/Harvey Moxley	28318 Kemptown Rd	12-00927247	Not evaluated as a site
(map 2, #15)	House ¹			(Recommended for inclusion
				in Clagettsville Historic
				District)

³Historic resource that was considered by the Historic Preservation Commission first for inclusion in a historic district and then for designation as a site.



Sites, continued

Resource No.	Resource Name	Address	Tax Account Numbe	
15/08-3	Robert B. and Susan	28322 Kemptown Rd	12-00937348	Not evaluated as a site
(map 2, #16)	Moxley House ¹			(Recommended for
				inclusion in Clagettsville
				Historic District)
15/08-4	Lewis and Laura Easton	28408 Kemptown Rd	12-00928787	Not evaluated as a site
(map 2, #17)	House ¹			(Recommended for inclusion
				in Clagettsville Historic
				District)
15/08-5	Ottie and Tressie Moxley	28411 Kemptown Rd	12-01884688	Not evaluated as a site
(map 2, #18)	House ¹			(Recommended for inclusion
				in Clagettsville Historic
				District)
15/08-6	Ollie and Lelia Moxley	28515 Kemptown Rd	12-00937304	Not evaluated as a site
(map 2, #19)	Farm ¹			(Not recommended for
				inclusion in Clagettsville
				Historic Distirct, removed
				from Locational Atlas)
15/09	Capt. Clagett-Hilton Farm	28055 Ridge Rd	12-00931661	Do not designate
				Removed from Locational
				Atlas
15/12	Thompson-Woodfield Farm	27211 Long Corner Rd	12-00944300	Do not designate
		27217 Long Corner Rd	12-00944297	Removed from Locational
				Atlas
15/13	Shipley-Mullinix Farm	27001 Long Corner Road	12-00937510	Designate
		Unknown		
15/14	Mullinix Store Site	Mullinix Mill Rd near	12-00935976	Do not designate
		Patuxent River		Removed from Locational
				Atlas
15/16	Clagett-Brandenburg Farm	26360 Mullinix Mill Rd	12-00924585	Designate
		and Tobacco House		
15/17	Sarah Brandenburg Farm	26301 Mullinix Mill Rd	12-00010180	Designate
15/19	Warthan-Day Farm	8711 Damascus Rd	12-00927420	Do not designate
				Removed from Locational
				Atlas
15/20	Mt. Lebanon Methodist	8115 Damascus Rd	12-00006405	Designate
	Protestant Church and			
	Cemetery			

¹Historic resource that was considered by the Historic Preservation Commission first for inclusion in a historic district and then for designation as a site.

Sites, continued

Resource No	b, Resource Name	Address	Tax Account Number	Planning Board Actions
5/21	John O. Etchison House	25611 Long Corner Road	12-03578743	Do not designate
				Removed from Locational
				Atlas
5/24	Wilson Warfield Farm	26725 Mullinix Mill Rd	12-00009330	Do not designate
				Removed from Locational
				Atlas
5/26	Fred Watkins House	7373 Damascus Rd	01-02518631	Do not designate
				Removed from Locational
				Atlas
5/27	Col. Lyde Griffith/Merhle	7305 Damascus Rd	01-00010362	Do not designate
	Warfield Farm	7307 Damascus Rd		Removed from Locational
				Atlas
5/28	Luther W. Moore Farm	7201 Damascus Rd	01-01724548	Do not designate
				Retained on Atlas
5/29-1	Mt. Tabor Methodist			
	Episcopal Church	24101 Laytonsville Rd	01-00006393	Not evaluated as an
	and Cemetery ¹			individual site
				(Not recommended for
				inclusion in Clagettsville
				Historic District, removed
				from Locational Atlas)
5/30	Log barn site	24899 Halterman Rd	01-009636	Do not designate
				Removed from Locational
				Atlas
5/71	Chrobot House (Margaret	24724 Hipsley Mill Rd	01-00009374	Designate
	Price House) ²			Added to Locational Atlas
5/73	Basil Warfield Farm ²	8201 Damascus Rd	01-0010395	Designate
		8251 Damascus Rd	(three dwellings including	Added to Locational Atlas
		8131 Damascus Rd	tenant house at 8201)	
		8251 Damascus Rd	01-00010407	
			(front yard for tenant house	
			at 8201)	
5/117	Mt. Lebanon School/site	26130 Mullinix Mill Rd	12-00938503	Designate
	of Mt. Lebanon Methodist			Added to Locational Atlas
	Episcopal Church ²			

I Historic resource that was considered by the Historic Preservation Commission first for inclusion in a historic district and then for designation as a site.

² Historic resource that was not on the original 1976 Locational Atlas and Index of Historic Sites in Montgamery County Maryland.

Upper Patuxent Area Historic Resources planning boars draft 99

Districts

15/8 Clagettsville Historic District - Evaluated Parcels

(The Planning Board recommends 34 out of 44 parcels for designation and that design guidelines for these parcels be taken up wit the County Council, and removed 10 parcels from the Locational Atlas.)

Major Building, Structure, or Feature on Parcel	Address	Tax Account Number	Planning Board Actions ^a
Farmland and driveway associated	28130 Kemptown Rd	12-00937188	Do not include in District
with 10/1 Friendship			Removed from Locational Atlas
Montgomery Chapel Methodist	28201 Kemptown Rd	12-01876507 (P922)	Include in District (and not evaluated
Protestant Church and Cemetery	Ridge Road	12-00936685 (P915)	as a site)
(see also 15/08-1)1	Ridge Road	12-00936982 (P867)	Contributing to District
Farmland	28218 Kemptown Rd	12-01628563	Do not include in District
			Removed from Locational Atlas
William and Ilda Moxley House	28230 Kemptown Rd	12-00937350	Do not include in District
			Removed from Locational Atlas
Edmund Rhodes and Joyce	28235 Kemptown Rd	12-00939713	Include in District
Warfield-Rhodes House			Non-contributing to District
Church parsonage	28241 Kemptown Rd	12-00936993	Include in District
			Contributing to District
Winfred Perkinson House	28305 Kemptown Rd	12-00923694	Include in District
			Contributing to District
Harvey W. Moxley House	28309 Kemptown Rd	12-00925818	Include in District
			Contributing to District
William and Agnes Haines House	28310 Kemptown Rd	12-00925740	Include in District
			Contributing to District
Empty lot	28313 Kemptown Rd	12-00927987	Include in District
(Darnes Acres Subdivision)			Non-contributing to District
Harvey W. Moxley Store	28314 Kemptown Rd	12-00934540	Include in District
Dwelling (Darnes Acres Subdivision)	28315 Kemptown Rd	12-00927998	Include in District
			Non-contributing to District
Dwelling	28317 Kemptown Rd	12-00934551	Include in District
(Darnes Acres Subdivision)			Non-contributing to District
Ira D. Moxley/Harvey Moxley House	28318 Kemptown Rd	12-00927247	Include in District (and not
(see also 15/08-2)'			evaluated as a site)
			Contributing to District

¹ Historic resource that was considered by the Historic Preservation Commission first far inclusion in a historic district and then for designation as a site,



³ Refers to tax porcels. Include in District means that the tax porcel has been evoluated and recommended for inclusion in the district. Do not include in District means that parcel has been evaluated and not recammended for inclusion. Contributing to District means that the parcel contains known buildings, structures, or features that contribute to the district's architectural and historical significance.

Districts, continued

			Contributing to District
Dwelling	28419 Kemptown Rd	12-00933170	Include in District
	·		Contributing to District
William B. Moxley Store	28416 Kemptown Rd	12-00929474	Include in District
			Contributing to District
Esworthy-Allnut House	28412 Kemptown Rd	12-00922713	Include in District
			Contributing to District
(see also 15/08-5)			evaluated as a site)
Ottie and Tressie Moxley House	28411 Kemptown Rd	12-01884688	Include in District (and not
2 monthly		12 00700204	Non-contributing to District
Dwelling	28409 Kemptown Rd	12-00933204	Include in District
			Contributing to District
(see also 15/08-4) ¹		TUILUE 12-00720707	evaluated as a site)
ewis and Laura Easton House	28408 Kemptown Rd	Part of 12-00928787	Non-contributing to District Include in District (and not
Dwelling	28407 Kemptown Rd	12-00935271	
Duallia	29407 Kamata a D.I	10.00025071	Non-contributing to District
Small modern outbuilding	28406 Kemptown Rd	12-00922611	Include in District
Darnes Acres Subdivision)		10.00002/11	Non-contributing to District
Evelyn Humerick House	28405 Kemptown Rd	12-00932084	Include in District
*		12.0022024	Contributing to District
lohn Burdette House	28404 Kemptown Rd	12-00928606	Include in District
Darnes Acres Subdivision)	20404 Kernel D.I	10.00000404	Non-contributing to District
Bowersox House	28403 Kemptown Rd	12-00924200	Include in District
House	0040014	10,0000,000	Contributing to District
Robert (Jake) and Orida Moxley	28332 Kemptown Rd	12-01901762	Include in District
Darnes Acres Subdivision)	00000 //	10.010017/0	Non-contributing to District
William Whitman House	28323 Kemptown Rd	12-00928878	Include in District
- table	000001/	10.0000070	Contributing to District
see also 15/08-3) ¹			as a site)
Robert B. and Susan Moxley House	28322 Kemptown Rd	12-00937348	Include in District (and not evaluated
Darnes Acres Subdivision)		10.00070.0	Non-contributing to District
Dwelling	28321 Kemptown Rd	12-00923295	Include in District
Darnes Acres Subdivision)			Non-contributing to District
Dwelling	28319 Kemptown Rd	12-00929031	Include in District

¹ Historic resource that was considered by the Historic Preservation Commission first for inclusion in a historic district and then for designation as a site.



³ Refers to tax parcels. Include in District means that the tax parcel has been evaluated and recommended for inclusion in the district. Do not include in District means

that parcel has been evaluated and not recommended for inclusion. Contributing to District means that the parcel contains known buildings, structures, or features that contribute to the district's architectural and historical significance. Non-contributing to District means the parcel does not contain known buildings, structures, or features that contribute to the district's architectural and historical significance.

Districts, continued

Major Building, Structure, or Feature on Parcel	Address	Tax Account Number	Planning Board Actions ³
Albert W. Baker/William and	28420 Kemptown Rd	12-00929417	Include in District
Minnie Moxley House			Contributing to District
Kaetzel House	28500 Kemptown Rd	12-00932701	Do not include in District
			Removed from Locational Atlas
Farmland	28505 Kemptown Rd	Part of 12-00929510	Do not include in District
			Removed from Locational Atlas
Millie Moxley and Fuller Phebus	28510 Kemptown Rd	12-00938811	Do not include in District
House			Removed from Locational Atlas
John Seipp House	28514 Kemptown Rd	12-00940517	Do not include in District
Ollie and Lelia Moxley Farm	28515 Kemptown Rd	12-00937304	Do not include in District
(see also 15/08-6)1			Removed from Locational Atlas
William Alfred Smith House	28520 Kemptown Rd	12-00933831	Do not include in District
			Removed from Locational Atlas
Isaac Moxley Farm Building	9915 Moxley Rd	12-00942788	Do not include in District
			Removed from Locational Atlas
John H. Clagett House	28001 Ridge Rd	Part of 12-00925807	Include in District
			Contributing to District
William C. Clagett House	28015 Ridge Rd	12-00931023	Include in District
			Contributing to District
Samuel D. Warfield House	28020 Ridge Rd	Part of 12-03673817	Include in District
,		(New tax ID as of Plat	Contributing to District
		No. 241221 "Damascus	
		Ridge" received by Circuit	
		Ct 9.2.2010)	
Warfield-Moxley Service Station	28030 Ridge Rd	12-00943098	Include in District
			Contributing to District

15/29 Etchison Historic District - Evaluated Parcels

(The Planning Board recommends 5 of 18 parcels for designation, and removed 13 parcels from the Locational Atlas.)

Major Building, Structure, or Feature on Parcel	Address		Planning Board Actions ³
Walter and Ida Allnutt House	6920 Damascus Rd	01-00000157	Include in District
		(Parcel P909)	Contributing to District
Nettie Hawkins Store	7000 Damascus Rd	01-00002486	Include in District
(Etchison Store)		(Parcel P805)	Contributing to District
Etchison-Hawkins House	7004 Damascus Rd		
Hawkins Feed Store	24230 Laytonsville Rd		

¹ Historic resource that was considered by the Historic Preservation Commission first for inclusion in a historic district and then for designation as a site.

³ Refers to tax parcels. Include in District means that the tax parcel has been evaluated and recommended for inclusion in the district. Do not include in District means that parcel has been evaluated and not recommended for inclusion. Contributing to District means that the parcel contains known buildings, structures, or features that contribute to the district's architectural and historical significance. Non-contributing to District means the parcel does not contain known buildings, structures, or features that contribute to the district's orchitectural and historical significance.



15/29 Etchison Historic District	- Evaluated Parcels continued
----------------------------------	-------------------------------

Major Building, Structure, or Feature on Parcel	Address	Tax Account Number	Planning Board Actions ^a
Thomas F. Hawkins House	7010 Damascus Rd	01-00000501	Include in District
		(Parcel P707)	Contributing to District
Mt. Tabor Methodist Episcopal	24101 Laytonsville Rd	01-00006393	Do not include in District (and not
Church-Cemetery (see also			evaluated as a site)
15/29-1)'			Removed from Locational Atlas
Claudia and Luther Howard	24110 Laytonsville Rd	01-00004372	Do not include in District
House			Removed from Locational Atlas
. Ernest and Ruth Hawkins	24114 Laytonsville Rd	01-00003914	Do not include in District
louse			Removed from Locational Atlas
Church parsonage	24115 Laytonsville Rd	01-00006770	Do not include in District
			Removed from Locational Atlas
Bogley House	24118 Laytonsville Rd	01-00000716	Do not include in District
			Removed from Locational Atlas
E. Dorsey Hawkins House	24119 Laytonsville Rd	01-00005764	Do not include in District
			Removed from Locational Atlas
itreet frontage	24124 Laytonsville Rd	Part of 01-02674452	Do not include in District
			Removed from Locational Atlas
Marshall House	24125 Laytonsville Rd	01-0172847	Do not include in District
			Removed from Locational Atlas
Street frontage	24130 Laytonsville Rd	01-02674441	Do not include in District
			Removed from Locational Atlas
Gertrude Bowman and Norman	24200 Laytonsville Rd	01-00004428	Do not include in District
Weber House			Removed from Locational Atlas
lames and Willie B. Gue House	24201 Laytonsville Rd	01-00004406	Do not include in District
			Removed from Locational Atlas
fom and Jane King House	24210 Laytonsville Rd	01-00005104	Do not include in District
			Removed from Locational Atlas
/irginia Weber and R. Washington	24211 Laytonsville Rd	01-00003663	Do not include in District
Sowman House			Removed from Locational Atlas
Hipsley-Hawkins House	24220 Laytonsville Rd	01-00003253	Include in District
		(Parcel P817)	Contributing to District
William and Pearl Moore House	24221 Laytonsville Rd	01-00007160	Include in District
		(Parcel P802)	Contributing to District

¹ Historic resource that was considered by the Historic Preservation Commission first for inclusion in a historic district and then for designatian as a site.

³ Refers to tax parcels. Include in District means that the tax parcel has been evaluated and recommended for inclusion in the district. Do not include in District means that parcel has been evaluated and not recommended for inclusion. Contributing to District means that the parcel contains known buildings, structures, or features that contribute to the district's architectural ond historical significance. Non-contributing to District means the parcel does not contain known buildings, structures, or features that contribute to the district's orchitectural and historical significance.



elected and appointed officials

county council

Valerie Ervin, President Roger Berliner, Vice-President Phil Andrews Marc Elrich Nancy Floreen George Leventhal Nancy Navarro Craig Rice Hans Riemer

county executive

Isiah Leggett

The Maryland-National Capital Park and Planning Commission Francoise Carrier, Chairman Elizabeth M. Hewlitt, Vice-Chairman

commissioners

Montgomery County Planning Board Françoise M. Carrier, Chairman Marye Wells-Harley, Vice Chairman Joseph Alfandre Amy Presley Norman Dreyfuss

historic preservation commission

Leslie K. Miles, Chair Sandra Heiler Jorge Rodriguez John Jessen Prince George's County Planning Board Samuel J. Parker, Chairman Sylvester J. Vaughns, Vice Chairman Sarah A. Cavitt Jesse Clark A. John Squire

William Kirwan M'Lisa Whitney Paul Treseder Craig D. Smith Joseph Coratola



The Process of Amending the Master Plan for Historic Preservation

The STAFF DRAFT PLAN is prepared for presentation to the Montgomery County Historic Preservation Commission. The Staff Draft reflects the recommendations of the Historic Preservation staff. The Historic Preservation Commission holds a public hearing and receives testimony, after which it holds public worksessions to review the testimony and revise the Staff Draft Plan as appropriate. When the Historic Preservation Commission's changes are made, the document becomes the Public Hearing Draft Plan.

The PUBLIC HEARING DRAFT PLAN reflects the Historic Preservation Commission's recommendations for amending the Master Plan for Historic Preservation. The Planning Board holds a public hearing and receives testimony, after which it holds public worksessions to review the testimony, considers the analysis and recommendations provided by the Historic Preservation Commission and Historic Preservation staff, and revises the Public Hearing Draft Plan as appropriate. When the Planning Board's changes are made, the document becomes the Planning Board Draft Plan.

The PLANNING BOARD DRAFT PLAN is the Planning Board's recommended Plan and reflects its revisions to the Public Hearing Draft Plan. The Regional District Act requires the Planning Board to transmit a master plan amendment to the County Council with copies to the County Executive who must, within sixty days, prepare and transmit a fiscal impact analysis of the Planning Board Draft Plan to the County Council. The County Executive may also forward to the County Council other comments and recommendations.

After receiving the Executive's fiscal impact analysis and comments, the County Council holds a public hearing to receive public testimony. After the hearing record is closed, the Council's Planning, Housing, and Economic Development (PHED) Committee holds public worksessions to review the testimony and makes recommendations to the County Council. The Council holds its own worksessions, makes revisions to the Planning Board Draft according to its assessment of which resources and districts should be designated, then adopts a resolution approving the Planning Board Draft Plan, as revised.

After Council approval the plan is forwarded to the Maryland-National Capital Park and Planning Commission for adoption. Once adopted by the Commission, the plan officially amends the master plans, functional plans, and sector plans cited in the Commission's adoption resolution.



planning board draft

Upper Patuxent Area Historic Resources

01

An Amendment to the Master Plan for Historic Preservation in Montgomery County

Montgomery County Planning Department www.MontgomeryPlanning.org





OFFICE OF THE COUNTY EXECUTIVE ROCKVILLE, MARYLAND 20850

Isiah Leggett County Executive

MEMORANDUM

April 26, 2012

TO: Roger Berliner, Council President

FROM: Isiah Leggett, County Executive

Planning Board Draft Master Plan Upper Patuxent Area Historic Resources

Thank for the opportunity to comment on the Montgomery County Planning Board's Draft Amendment to the Master Plan for Historic Preservation: Upper Patuxent Area Historic Resources. My staff would like to acknowledge the Planning Board's thorough and detailed analysis of the 31 upcounty resources.

Please find attached comments from Montgomery County Fire and Rescue Service; and the Department of Transportation. The coordination of environmental settings and designations with master planned rights-of-way is a critical component of this evaluation process. Potential conflicts between the future transportation network and historic resources have been identified for the County Council's review and consideration.

Should you have any questions regarding the technical comments, please contact Mr. Bob Simpson, Senior Planning Specialist, Department of Transportation at <u>bob.simpson@montgomerycountymd.gov</u>

Attachments

SUBJECT:





MONTGOMERY COUNTY FIRE AND RESCUE SERVICE

Isiah Leggett County Executive Richard R. Bowers Fire Chief

MEMORANDUM

April 6, 2012

TO:	Greg Ossont, Deputy Director
	Department of General Services
FROM:	Richard R. Bowers, Chief Juhand Bu Montgomery County Fire and Rescue Service

SUBJECT: Planning Board Draft Amendment to the Master Plan for Historic Preservation: Upper Patuxent Area Historic Resources

Thank you for the opportunity to comment on the document titled, "Planning Board Draft Amendment to the Master Plan for Historic Preservation: Upper Patuxent Area Historic Resources," as well as the February 28, 2012 letter from Planning Board Chair Francoise Carrier to County Executive Isiah Leggett. Based on review of these documents by my staff, I take no exception to the recommendations presented; however, should any of the referenced structures be considered for public use at some future date, applicable life safety codes adopted by Montgomery County and mandated by County Code would apply to safeguard persons visiting these structures.


Should you have questions, please contact Planning Section Manager Scott Gutschick at 240-777-2417.

RRB/SG:cph

cc: A/C Michael Donahue, Office of the Fire Marshal Scott Gutschick, Planning Section Manager, MCFRS

Office of the Fire Chief

101 Monroe Street, 12th Floor • Rockville, Maryland 20850 • 240-777-2400 • 240-777-0725 TTY • 240-777-2443 FAX www.montgomerycountyind.gov



Montgomery County Department of Transportation Comments on Upper Patuxent Area Historic Resources – Planning Board Draft MNCPPC, February 2011 April 2012

General Concerns

- The Environmental Setting of Friendship (10/1) should be reduced to exclude the master planned right-of-way (r/w) of Kemptown Road (a Maryland State Highway - MD 80). Map 3 (page 44) does not show any contributing features within that area. The Environmental Setting description on page 45 should be revised accordingly.
- 2. The Historic District Boundary of the Clagettsville Historic District (15/8) should be reduced to exclude the <u>master planned</u> r/w of Ridge Road (MD 27), and the <u>existing</u> r/w of Kemptown Road (MD 80) south of property 28235. There are no contributing features within these areas.
- 3. The Environmental Setting of Sarah Brandenburg Farm (15/17) should be reduced to exclude the existing pavement of Mullinix Mill Road within the parcel. Map 9 (page 68) does not show any contributing features within the area.
- 4. Since it appears that the entire parcel is necessary for the Environmental Setting for Mt. Lebanon Methodist Protestant Church and Cemetery (15/20), the amendment should propose a modified master planned alignment for Damascus Road (MD 108) to avoid the parcel so there will be no transportation/historic resource conflict in the future.
- 5. More guidance is needed for Etchison Historic District (15/29) with regard to the obvious conflict between the master planned r/w for Laytonsville Road (MD 108) and three contributing buildings. The amendment should propose a modified master planned alignment for MD 108 to avoid the buildings so there will be no transportation/historic resource conflict in the future.
 - 6. The Environmental Setting of Basil Warfield Farm (15/73) should be reduced to exclude the master planned right-of-way (r/w) of Damascus Road (MD 108). Map 13 (page 78) does not show any contributing features within that area, and only the Tenant House close by. The Environmental Setting description on page 79 should be revised accordingly.
 - 7. The correct address for the Mt. Lebanon School/Site of Mt. Lebanon Methodist Episcopal Church (15/117) needs to be determined, and consistently used. It is shown as <u>26310</u> Mullinix Mill Road on pages 39 and 43, but as <u>26130</u> Mullinix Mill Road on pages 80, 81, and 99.

Specific Comments

p. 9 - correct name of 12/10 James Lauman Farm in footnote 3.

p. 13 - bold Parr's Spring (15/1) on the third line of the second paragraph

p. 15 – bold Clagett-Brandenburg Farm (15/16) on the eighth line of the second complete paragraph

p. 19 – check the spelling of "Friendhship" on the sixth line of the bottom paragraph; is that a historical spelling (in which case add "[sic]" after it) or a typo?

p. 20 – bold Mt. Lebanon Methodist Protestant Church (15/20) on the seventh line of the top paragraph

p. 23 - check formatting of the word "requirements" in the top paragraph
correct name of Warthan-Day Farm (15/19) in top paragraph; add the dash to make it consistent with the rest of the plan

p. 28 – correct the first sentence in the fourth paragraph to state, "One of the . . . just over the county line."

p. 29 – correct the first sentence in the fifth paragraph to state, "The Two-Door House, is a two-story" (i.e., delete the comma and replace with the word "is")

p. 39 – correct separator line in Table 1 by moving it under the words "Church and Cemetery" for listing #27

- correct listing #37 by moving the road name and tax i.d. information to the Street Address column

- check address of listing #38 (see General Concerns 7. above)

- add a footnote to Table 1 listing sites #14 through #19 and #34 and providing a brief explanation of why they were evaluated by the HPC but not listed on Table 1

p. 43 – check address of resource #15/117 (see General Concerns 7. above)

p. 51 – correct the second sentence in the second bullet to state, "Existing visual cues . . . by a central institution of <u>or</u> business (here a church),"

- do not bold Friendship (10/1) or Becraft Farm (15/6) on this page; per the note at the top of the page they are not part of the Historic District)

p. 52 – correct the formatting of the word "cousins" in the indented quotation

p. 53 – do not bold Friendship (10/1) under Cornelius Moxley; it is not within the Historic District

- where is 28501 Kemptown (shown under James A. Moxley m. Hattie Easton)?; no such parcel address is shown on Map 6

p. 54 – correct the formatting of the word "decorative" in the indented quotation within the People's Lumber inset box

p. 56 – delete "Locational Atlas Resource" from the last sentence of the top paragraph

- bold (28015 Ridge Road) in the fifth sentence of the fourth paragraph

- bold 28001 Ridge Road (twice) in the bottom paragraph

p. 57 - bold (28015 Ridge Road) in the first sentence of the top paragraph
where is 28105 Ridge Road (mentioned in the second paragraph)?; no such parcel address is shown on Map 6

- bold 28001 Ridge Road in the first sentence of the second paragraph

p. 58 – correct **28020** <u>Ridge Road</u> in the first complete sentence of the top (partial) paragraph

- where is **28418** Kemptown Road (mentioned in the third paragraph) and should it be bold?; no such parcel address is shown on Map 6

- bold 28015 Ridge Road in the fourth paragraph

- do not bold 28130 Ridge Road in the bottom paragraph

p. 59 - do not bold 28230 Kemptown Road next to #5

- where is 18230 Kemptown Road (mentioned in the second paragraph)?

p. 68 – a consistent name for the tributary shown on Map 9 is needed; is it "Scott" Branch as shown here and on Map 14 (p. 80) or "Scotts" Branch as shown in the text on p. 81?

p. 72 – show the master planned r/w for Hipsley Mill Road (Rustic Road "R-23") with a 70' minimum r/w width

p. 80 - check address of this resource (see General Concerns 7. above)
- a consistent name for the tributary shown on Map 14 is needed; is it "Scott" Branch as shown here and on Map 9 (p. 68) or "Scotts" Branch as shown in the text on p. 81?

p. 81 - check address of this resource (see General Concerns 7. above)
- a consistent name for the tributary named in the text is needed; is it "Scott" Branch as shown on Map 9 (p. 68) and on Map 14 (p. 80) or "Scotts" Branch as shown here?

p. 85 – is the address for 15/3 Rezin Moxley House on Medd <u>Road</u> as shown in Table 5 here or <u>Avenue</u> as shown on p. 88?

p. 88 - is the address for 15/3 Rezin Moxley House on Medd Avenue or Road?

p. 95 - correct the name of the resource as Luther W. Moore Farm

p. 97 - is the address for 15/3 Rezin Moxley House on Medd Ave. or Rd.?

p. 99 - check address of resource #15/117 (see General Concerns 7. above)

p. 102 - add separator lines between listings in the Table for resource 15/29 at the bottom of the page



Office of the Secretary

Martin O'Malley, Governor Anthony G. Brown, Lt. Governor Earl F. Hance, Secretary Mary Ellen Setting, Deputy Secretary The Wayne A. Cawley, Jr. Building 50 Harry S. Truman Parkway Annapolis, Maryland 21401 Internet: www.mda.state.md.us Agriculture | Maryland's Leading Industry

410.841.5700 Beldmore/Washington 301.261.8106 Washington, D.C. 410.841.5914 Fax 800.492.5590 Toll Free

MARYLAND AGRICULTURAL LAND PRESERVATION FOUNDATION March 30, 2012

Isiah Leggett, County Executive Executive Ofice Building 101 Monroe Street, 2nd Floor Rockville, MD 20850

Re: Upper Patuxent Area Historic Resources Mater Plan Historic Preservation Designation: Molesworth-Burdette/Rock Hill Orchard

Dear County Executive Leggett

I am writing to you to request your assistance in representing our concerns to the Montgomery County Council with respect to the Upper Patuxent Area Historic Resources Master Plan, which the Planning Board recently sent you for your review. We have been told that your office has a 45 day comment period to provide your formal recommendation to the County Council. The Foundation would like to take this opportunity to address our concerns regarding the proposed Master Plan, specifically regarding the historic preservation designation of the Molesworth-Burdette historic resource (found on page 49 of the Master Plan). This property is more commonly referred to as Rock Hill Orchard, located along Route 27 in the Damascus area of the County. The Foundation purchased an agricultural easement for close to \$1,000,000 on this property in December of 2007, which perpetually protects the entire farm for agricultural uses. The Foundation's easement is memorialized by a Deed of Easement dated December 6, 2007 and recorded among the Land Records of Montgomery County in Liber 35859 folio 535 ("the Deed of Easement"). A copy is enclosed herewith.

The Foundation's concerns regarding the historic preservation designation are three-fold. First, from discussions between Foundation staff, County Planning staff, and Historic Preservation Commission staff, it is our understanding that the purpose of designating this farm is to protect the agricultural character and historic integrity of the farm into the future. The recorded agricultural easement in the County Land Records accomplishes that goal in perpetuity. The purpose of the agricultural easement is to "enable the land to remain in agricultural use for the production of food and fiber by preserving and protecting in perpetuity its agricultural value, character, use and utility and to prevent any use or condition of the land that would impair or interfere with its agricultural value, character, use or utility." [Deed of Easement Page 3, Section I] The Foundation is concerned that the historic preservation designation may create a conflict in the future with the State easement. Agricultural methods are constantly evolving for the production of food and fiber. Such evolving methods may clash with the Historic Preservation Commission's vision of "customary farming operations."

Second, we are concerned about the "environmental setting" proposed to surround the historical structures on the farm. When the Foundation staff was originally asked about a historic preservation designation, it was our understanding that it would affect only the historic structures and possibly an acre surrounding them for the "environmental setting." We have since learned that the proposed Master Plan includes the entire 140 acre property as part of the "environmental setting." The easement specifically states that "Unless written approval is first obtained from the Grantee, no easement or other restriction may be granted to any person or government agency in the land subject to this deed of easement" (emphasis added)[Deed of Easement Page 4 Section II.A.3]. Designating a property for historical

preservation that is already encumbered with a State agricultural easement is a further restriction on the easement land. Prior approval from the Foundation Board of Trustees for such a restriction is required because of the impact that the historical designation would have upon agricultural uses and structures on that land.

Finally, if Rock Hill Orchard, or any property encumbered with an agricultural easement, is designated for historic preservation, the owners of the property would be required to obtain approval from the Historic Preservation Commission prior to altering the property, including construction of new agricultural buildings. Through the Historic Work Permit process, a landowner may be required to alter the design or materials of a planned agricultural structure to meet the historic guidelines or criteria. This could result in higher costs for materials or design, which may price the farmer out of the ability to proceed with their agricultural plan for the property, which is unacceptable to the Foundation.

The Foundation is generally not adverse to the designation of properties for historic preservation; in fact we can see the benefit of the designation as another "tool" to help protect large landscapes for a variety of purposes and uses. However, the Foundation's Board of Trustees must approve the designation since the property is encumbered with a MALPF easement. The Foundation has established a process for approving restrictions that would overlay its easements. The Montgomery County Planning staff is aware of this process and can assist the County in bringing an application forward with the landowner's consent.

In addition, I would like to ask you to consider modifying the Master Plan as follows:

- 1. the historic preservation designation should be limited to the structures that have been deemed to be historical in nature;
- 2. revise the "environmental setting" to only encompass a limited area around the identified historic structures, possible 1 acre or less; and
- the historic preservation designation should also recognize the superiority of the Foundation's easement and that the historic designation will not interfere with the agricultural integrity of the land.

There is a balance that must be achieved between protecting historic buildings, features, and landscapes and protecting agricultural lands and agricultural uses. The historic aspect looks to the past and how to maintain the status quo. The agricultural aspect looks toward the future and how agriculture can continue to be viable not only economically, but also as a lifestyle for generations to come. The Foundation looks forward to working together with Montgomery County to realize that balance.

If you have any questions, or would like to discuss this matter further, I would be happy to speak with you or your staff at your convenience. I can be reached at 410-841-5860, or by e-mail at <u>westcs@mda.state.md.us</u>. Thank you for the opportunity to provide input during your review period.

Sincerely,

and & West

Carol S. West Executive Director

Enclosure

CC:

Earl F. Hance, Secretary Robert F. Stahl, Jr., Foundation Board of Trustees Chairman David Scott, Montgomery County Agricultural Preservation Advisory Board Chairman John and Mary Fendrick Jeremy Criss, Ag Services Manager DED



Maryland Department of Planning Maryland Historical Trust

Richard Eberhart Hall Secretary

Matthew J. Power Deputy Secretary

Martin O'Malley Governor

Anthony G. Brown Lt. Governor

June 5, 2012

Mr. Jeffrey Zyontz Legislative Attorney Council Office Building, 5th Floor 100 Maryland Avenue Rockville, Maryland 20850

Dear Mr. Zyontz:

On May 8, 2012, I received your inquiry regarding the potential designation of a historic resource by the Montgomery County Council. The specific property in this instance is the Molesworth-Burdette property, which also is commonly referred to as Rock Hill Orchard, located along route 27 in the Damascus area. Your message included a letter from the Executive Director of the Maryland Agricultural Land Preservation Foundation (MALPF) which raised the possibility of a conflict between their agricultural easement and designating a farm covered by such an easement as a historic resource in the County's Master Plan for Historic Preservation. Specifically, you asked me, "Do you share the opinion of the foundation that a conflict exists between the two programs." In brief, it is not our opinion or experience that a conflict exists between agricultural preservation easements and county designation of historic resources.

The MALPF letter accurately observes that "There is a balance that must be achieved between protecting historic buildings, features, and landscapes and protecting agricultural lands and agricultural uses." Elsewhere in their letter, MALPF states that

... it is our understanding that the purpose of designating this farm is to protect the agricultural character and historic integrity of the farm into the future. The recorded agricultural easement in the County Land Records accomplishes that goal in perpetuity.

The MALPF easement admirably accomplishes the valuable goal of preserving and protecting the property's *agricultural* character and use. In so doing, it also may incidentally protect some elements that constitute the property's *historic* character; but the two, while closely allied in this case, are not identical. An approach that upholds one public value of the property while ignoring or denying any protection to another demonstrated public value is not likely to lead to "balanced" solutions.

Almost any publicly-regulated project involves consideration of more than one public value or benefit, and in many cases those values are competing. For example, one of the most controversial and challenging projects in which our office has been involved in recent years was design and construction of the Inter-County Connector. At the alternatives consideration stage, we and the State Highway Administration identified over 300 instances of *potential* adverse impacts on historic and archaeological

100 Community Place Crownsville, Maryland 21032-2023 Telephone: 410.514.7600 Fax: 410.987.4071 Toll Free: 1.800.756.0119 TTY Users: Maryland Relay Internet: www.marylandhistoricaltrust.net

00

Mr. Jeffrey Zyontz Page 2 June 5, 2012

resources. After working together to accomplish our mutual purposes, the ICC ended up involving adverse impacts to only 5 properties: 3 archaeological sites where the important artifacts and information were retrieved through professional excavations; and 2 historic buildings (one of which was a historic farmstead) where impacts were adequately mitigated through highway design alterations and intervening landscape screening. That outcome did not result from asserting the absolute primacy of transportation demands, or by allowing historic and archaeological sites to become obstacles to the project's purposes.

Our office has conducted such regulatory reviews for over four decades (I personally have been involved in such reviews for 38 years). Our current review workload is in excess of 6,000 projects annually. Among those, there have been many cases involving working historic farmsteads, probably numbering into, at least, the hundreds. I have polled our regulatory staff, and neither they nor I can identify a single project where a conflict between modern agricultural use and historic preservation caused a failure to agree among the consulting parties. The Montgomery County Historic Preservation Commission operates under legal authorities that differ somewhat from those we follow; however, the professional standards they employ are virtually identical to ours, and they enjoy a statewide reputation for their reasonable and "balanced" approach. Representatives of the Montgomery County Historic Preservation conflict arose between an ongoing modern agricultural use and appropriate treatment of historic properties.

I am not adequately familiar with the Molesworth-Burdette property to have an informed opinion of the appropriate historic environmental setting for the property. On the other hand, our long experience with the HPC does not suggest that they would have made an arbitrary and capricious decision in this case, but rather one based on the presence or absence of historic resources – which includes more than just buildings. It is extremely rare to have the opportunity to protect both the surviving tangible elements of a historic property *and* its historic function within the community. Thus I suspect that preserving the continuing agricultural viability of this property is important to the HPC as it is to MALPF, albeit for distinct reasons.

If I may answer any questions or provide any further information, do not hesitate to contact me at (410) 514-7602 or <u>rlittle@mdp.state.md.us</u>.

Sincerely,

J. Rodney Little Director and State Historic Preservation Officer

cc: Richard E. Hall Carol S. West Scott Whipple Charles L. Edson Charlie Stek



Office of the Secretary

Martin O'Malley, Governor Anthony G. Brown, Lt. Governor Earl F. Hance, Secretary Mary Ellen Setting, Deputy Secretary The Wayne A. Cawley, jr. Bullding 50 Harry S. Truman Parkway Annapolis, Maryland 21401 Agriculture | Maryland's Leading Industry

410.841,5700 Baltimore/Washington 301.261.8106 Washington, D.C. 410.841.5914 Fax 800.492.5590 Toll Free

Internet: www.mda.state.md.us

MARYLAND AGRICULTURAL LAND PRESERVATION FOUNDATION June 6, 2012

Mr. Jeffery Zyontz Legislative Attorney Council Office Building, 5th Floor 100 Maryland Ave Rockville, MD 20850

Re: Upper Patuxent Area Historic Resources Mater Plan Historic Preservation Designation: Molesworth-Burdette/Rock Hill Orchard

Dear Mr. Zyontz:

I was copied on a letter that Mr. Rodney Little, Director and State Historic Preservation Officer, provided to you on June 5, 2012 (enclosed). His letter was issued at your request regarding his opinion whether or not a Maryland Agricultural Land Preservation Foundation (MALPF) easement may conflict with a historic preservation designation on the Molesworth-Burdette/Rock Hill Orchard property. You provided Mr. Little a letter I sent to County Executive Leggett regarding this matter dated March 30, 2012 (enclosed).

There are some points that Mr. Little raises in his letter with which I agree, such as when he discussed the property's agricultural character and the property's historical character, he states that "...the two, while closely allied in this case, are not identical." The fact that they are not identical is the reason MALPF strongly believes there is a potential for conflict at some point in the future.

Mr. Little has been involved with historical projects for decades, and is an excellent resource for that area. However, neither MHT, nor any other state agency, is the Grantee of the easement that encumbers the property in question. The easement identifies the State of Maryland, to the use of the Department of Agriculture, on behalf of the Maryland Agricultural Land Preservation Foundation as the Grantee. All interpretation and enforcement of this easement lies with MALPF; any opinion issued by another state agency is irrelevant.

Let me reiterate what I stated in my letter to the County Executive. The language of the easement specifically states that "Unless written approval is first obtained from the Grantee, no easement or other restriction may be granted to any person <u>or government agency</u> in the land subject to this deed of easement" (emphasis added)[Deed of Easement Page 4 Section II.A.3]. Designating a property for historical preservation that is already encumbered with a State agricultural easement is a further restriction on the easement land. Prior approval from the Foundation Board of Trustees for such a restriction is required.

Further, COMAR 15.15.01.17 F. (1) states, "After a landowner has sold an agricultural preservation easement to the Foundation, the landowner may not grant or permit another to establish an easement, right of way, or other servitude in that land without the Foundation's written permission. (emphasis added). In not seeking the Foundation's permission to institute the servitude of the historic preservation designation, Montgomery County would be causing the landowner, a Montgomery County constituent, to be in violation of the MALPF Easement.

While I am preparing written and oral testimony to provide to the Montgomery County Council as part of the public record for the June 12, 2012 public hearing regarding the Amendment to the Master Plan, I felt it important to respond immediately to the letter sent by Mr. Little. If you have any questions, or would like to discuss this matter further, I would be happy to speak with you. I can be reached at 410-841-5860, or by e-mail at <u>carol.west@maryland.gov</u>.

Sincerely,

Canol & West

Carol S. West Executive Director

Enclosures (2)

cc: Earl F. Hance, Secretary, MD Department of Agriculture Robert F. Stahl, Jr., Foundation Board of Trustees Chairman J. Rodney Little, Director MD Historical Trust Richard Hall, Secretary, MD Department of Planning Scott Whipple Charles L. Edson Charlie Stek Jeremy Criss, Ag Services Manager, Montgomery County DED

