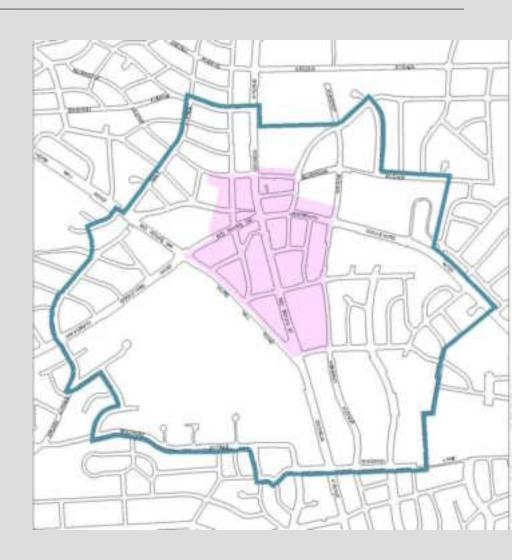


Wheaton CBD & Vicinity Sector Plan area boundaries



today's agenda

purpose

provide information
why update the plan?
what is a sector plan?
issues we think need to be addressed
community feedback on issues and opportunities
answer your questions

why update the plan?

revisit the planning framework

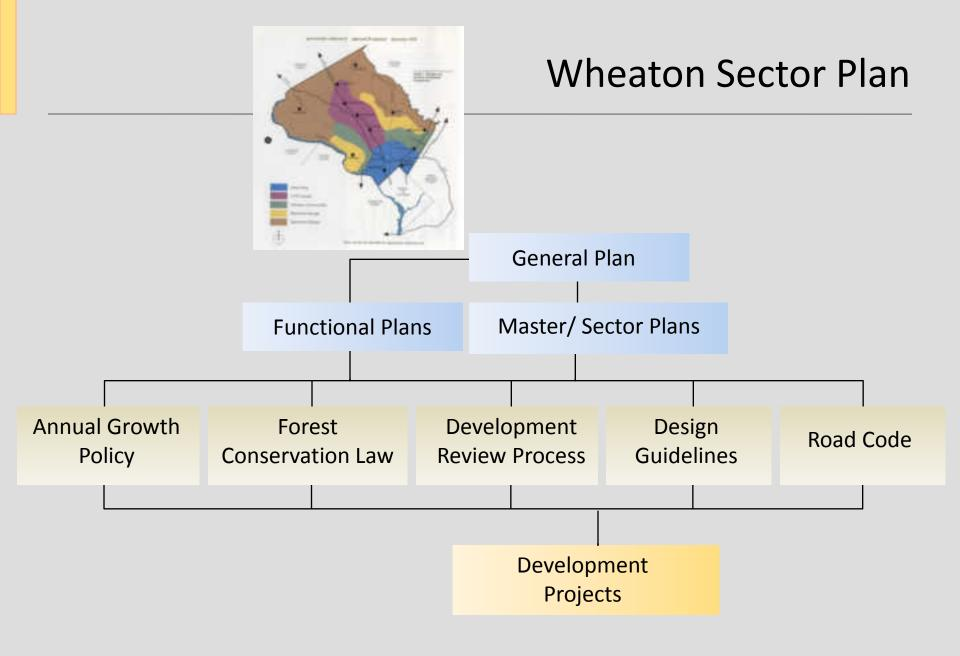
refine the vision


consider sustainability

revisit zoning

focus on walkability/design







urban ring

lively centers with jobs and housing

compact development

mixed use communities

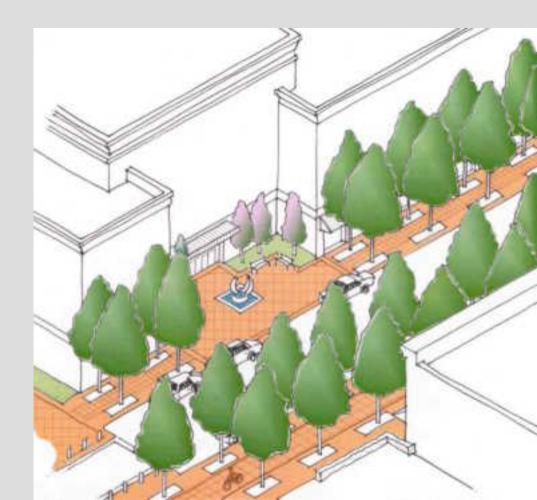
choice of housing

transportation options



framework for development

vision
mix of uses
zoning
supporting infrastructure
attractive environment




issues we think need to be addressed

revitalization sustainability land use connectivity environment quality of life



issues we think need to be addressed

urban design open space preservation



sustainability = green

connected communities
efficient transportation
energy conservation
reduced driving
energy efficient buildings





land use

commercial center
local services
regional retail
residential
office
open space
infill development



circulation

pedestrian network bikeways improved transit service parking roads

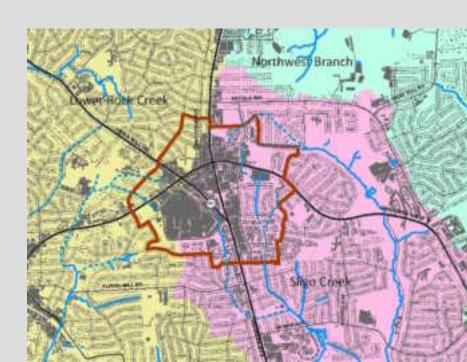




environment

scarcity of trees runoff lacks green connections higher air temperatures

channelized streams stormwater management excessive paving



urban design / public realm

sidewalks street trees architecture public spaces





preservation

historic sites community identity architectural character cultural heritage singular details



open space

parks
trails
green space
public open spaces
connectivity



Character

pedestrian oriented ethnic flavor eclectic business mix visual appeal art and culture





revitalization

sector plan's role

framework for development common vision mix of uses zoning supporting infrastructure attractive environment





revitalization

favorable economic conditions strong demographics need (housing, retail, office) investment







revitalization

government support public sector commitment inter-agency cooperation community support



revitalization

attractive + safe + clean environment well maintained store fronts eyes on the street



opportunities

county owned parcels surface parking leveraging public facilities shopping mall metro



challenges

level of growth kind of growth location of growth preservation of small business implementation



Wheaton Since 1990









communicating the plan existing wheaton



Wheaton Sector Plan Update

products and schedule

issues report	May 29	2008
draft plan	December	2008
public hearing draft plan	January	2009
planning board draft plan	Spring	2009
approved and adopted plan	January	2010
sectional map amendment	May	2010

Wheaton Sector Plan Update

get involved!

community meetings April 2008

June 2008

September 2008

public hearing February 2009

Wheaton Sector Plan Update

contact us

- web site
 http://www.mcparkandplanning.org/community/wheaton_cbd.shtm
- Sandy Tallant (301) 495 -1329
 Khalid Afzal (301) 495 4650
- M-NCPPC Planning Department Community-Based Planning 8787 Georgia Avenue Silver Spring, Maryland 20910