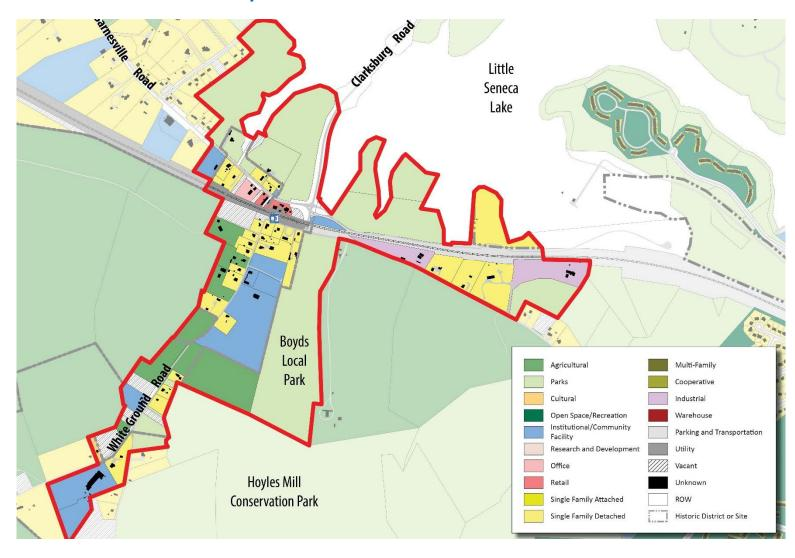


Land Use and Zoning



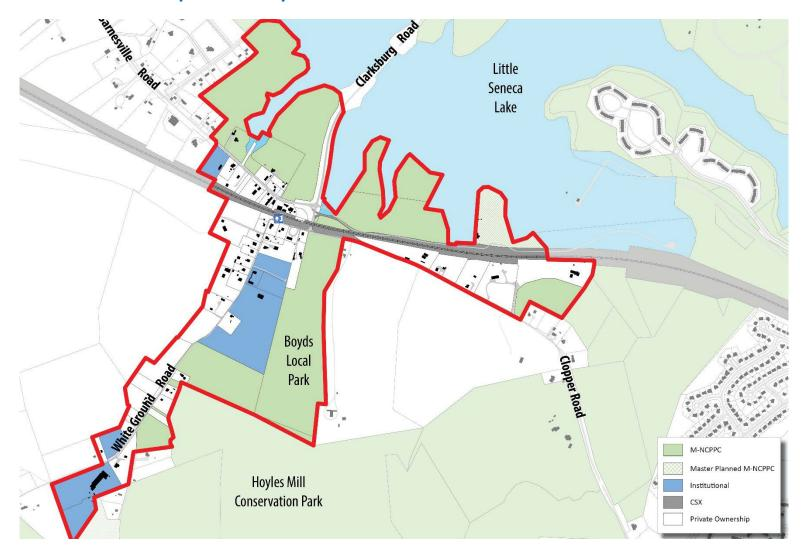
Land Use - Boyds





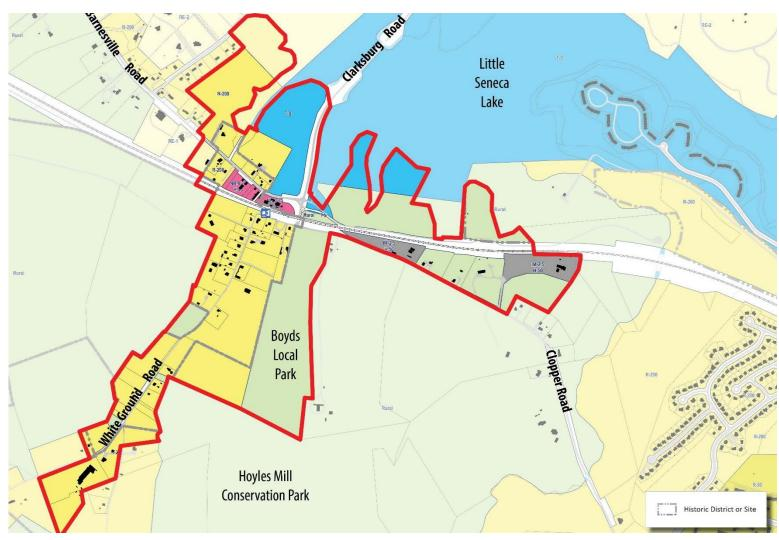


Ownership - Boyds





Zoning - Boyds







Zoning - Boyds

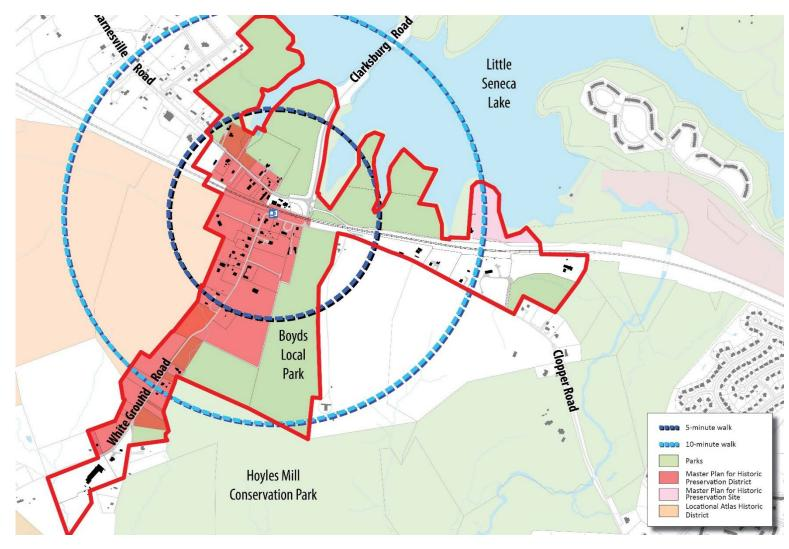


► Current zones:

- NR-0.75, H-45
- ⊳ IM-2.5, H-50
- ▶ R-200
- > RE-1
- Rural
- ▶ Town Sector (T-S)

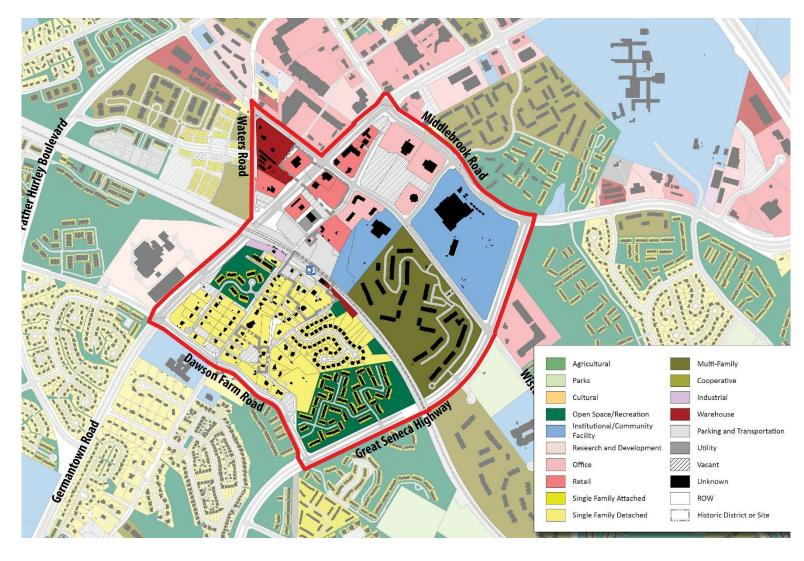


Walking to MARC - Boyds



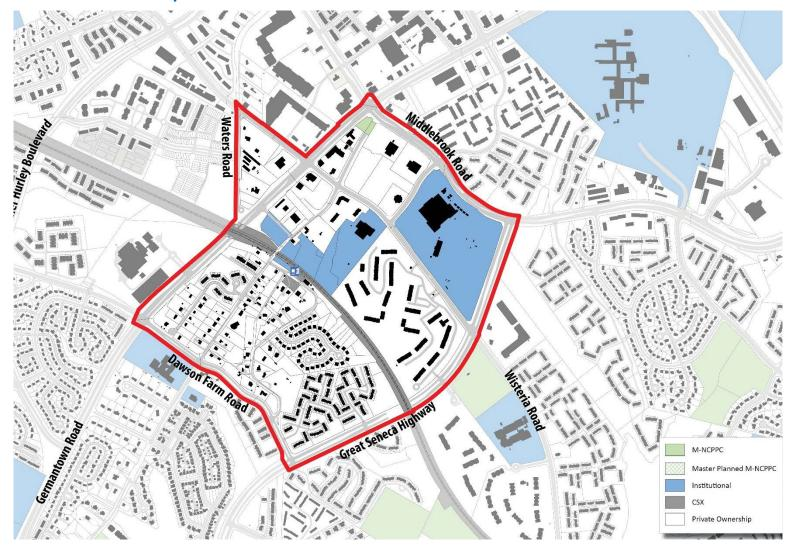


Land Use - Germantown



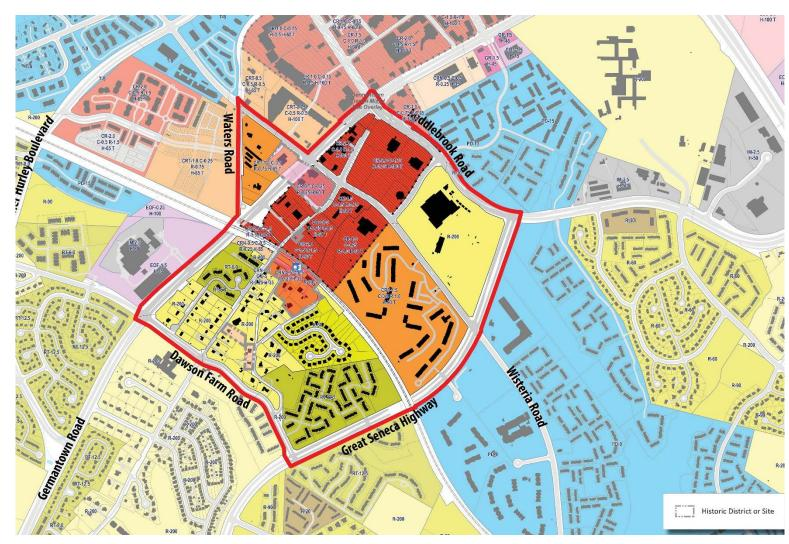


Ownership - Germantown





Zoning - Germantown







Zoning - Germantown



- ► Current zones north of tracks:

 - CR-0.75, C-0.25, R-05, H-60T

 - CR-1.5, C-0.5, R-1.0, H-90T

 - CR-2.0, C-1.0, R-1.5, H-100T
 - ▶ R-200
 - Germantown Transit Mixed Use Overlay



Zoning - Germantown



- Current zoning south of the tracks
 - CRN-0.5, C-0.5, R-0.25, H-35
 - ⊳ R-200
 - ▶ R-60
 - ▶ RT-6.0
 - ▶ RT-12.5



Walking to MARC - Germantown

